Public Document Pack

Penalita House, Tredomen Park, Ystrad Mynach, Hengoed CF82 7PG Tý Penalita, Parc Tredomen, Ystrad Mynach, Hengoed CF82 7PG



www.caerphilly.gov.uk www.caerffili.gov.uk

For all enquiries relating to this agenda please contact Rebecca Barrett (Tel: 01443 864245 Email: barrerm@caerphilly.gov.uk)

Date: 27th October 2021

Dear Sir/Madam,

A digital meeting of the **Planning Committee** will be held via Microsoft Teams on **Wednesday, 3rd November, 2021** at **5.00 pm** to consider the matters contained in the following agenda. You are welcome to use Welsh at the meeting, a minimum notice period of 3 working days is required should you wish to do so.

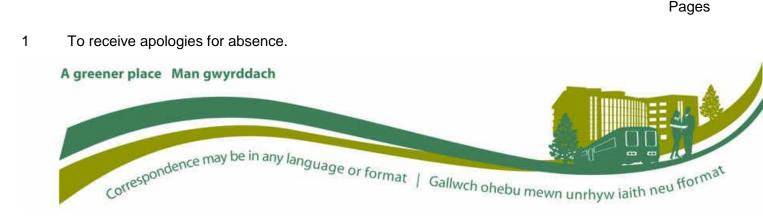
This meeting will be recorded and made available to view via the Council's website, except for discussions involving confidential or exempt items. Therefore the images/audio of those individuals present and/or speaking at Planning Committee will be publicly available to all via the recording on the Council website at <u>www.caerphilly.gov.uk</u>

Due to restrictions in relation to Covid19, Planning Committee Site Visits have been suspended and this meeting will not be open to the press and general public. However interested parties may make a request to attend remotely and speak in regard to any item on this agenda. To obtain further details on this process please contact the Committee Clerk at <u>barrerm@caerphilly.gov.uk</u>

Yours faithfully,

Christina Harrhy CHIEF EXECUTIVE

AGENDA



2 Declarations of Interest.

Councillors and Officers are reminded of their personal responsibility to declare any personal and/or prejudicial interest(s) in respect of any item of business on this agenda in accordance with the Local Government Act 2000, the Council's Constitution and the Code of Conduct for both Councillors and Officers.

To receive and consider the following report(s): -

3 Application No. 20/0702/FULL - Gelliargwellt Uchaf Farm, Gelligaer Road, Gelligaer, Hengoed, CF82 8FY.

1 - 36

4 Application No. 21/0585/RM - Land At Former Pontllanfraith House, Blackwood Road, Pontllanfraith.

37 - 64

Circulation:

Councillors M.A. Adams, Mrs E.M. Aldworth (Vice Chair), C. Andrews, J. Bevan, M. Davies, N. Dix, J.E. Fussell, R.W. Gough, L. Harding, A.G. Higgs, A. Hussey, B. Miles, J. Ridgewell, R. Saralis (Chair), J. Simmonds and J. Taylor

And Appropriate Officers

HOW WE WILL USE YOUR INFORMATION

Those individuals that attend committee meetings to speak/give evidence will be named in the minutes of that meeting, sometimes this will include their place of employment or business and opinions expressed. Minutes of Meetings including details of speakers will be publicly available to all via the Council website at www.caerphilly.gov.uk. except for discussions involving confidential or exempt items.

You have a number of rights in relation to your information, including the rights of access to information we hold about you and the right of complaint if you are unhappy with the way your information is being processed.

For further information on how we process your information and your rights please view the <u>Full Committee Meetings Privacy</u> <u>Notice</u> on our website or contact Legal Services by email <u>griffd2@caerphilly.gov.uk</u> or telephone 01443 863028.

Application Number: 20/0702/FULL

Date Received: 24.08.2020

Applicant: Bryn Aggregates Ltd

Description and Location of Development: Enable the retention of, and proposed extension to, quarry operations including new drainage systems and settlement ponds, landscape bunds and associated works and a site restoration scheme. - Gelliargwellt Uchaf Farm Gelligaer Road Gelligaer Hengoed CF82 8FY

APPLICATION TYPE: Full Application

SITE AND DEVELOPMENT

Location: Gelliargwellt Uchaf Farm, Gelligaer Road, Gelligaer, Hengoed, CF82 8FY.

<u>Site description:</u> The application site has an area of approximately 29 hectares encompassing the existing Bryn Quarry and surrounding land. Bryn Quarry is situated at Gelliargwellt Uchaf Farm, which is a dairy farm and in addition to this and the existing quarry the applicant's other business activities such as waste recovery and recycling, and an anaerobic digestion facility within land between Gelligaer, Nelson and Trelewis. In terms of the application site relative to the surrounding settlements this can be broadly summarised as follows; Gelligaer lies to the north, Penybryn to the East, Trelewis to the west and Nelson to the south-west.

<u>Development:</u> Enable the retention of, and proposed extension to, quarry operations including new drainage systems and settlement ponds, landscape bunds and associated works and a site restoration scheme.

The submitted planning statement describes the proposal as seeking to continue quarry activities as well as extend the existing quarry with a saleable resource of approximately 2.6 million tonnes of Pennant sandstone. The existing quarry will be extended with a series of 'cuts', which will work the resource in a northerly and then westerly direction beginning at the southern boundary of the site and extending northwards throughout the proposed working period and subsequently westwards. The proposed extension will sit within a bund (part of which is constructed) which is proposed to be completed in full prior to any extraction within the extension area. The application seeks to consolidate the previous permissions for the existing quarry into a new permission to cover this and the extension to the quarry along with supporting infrastructure including alterations to the existing surface water attenuation management system which will be upgraded with new settling lagoons before connecting into the adjacent watercourse.

The stone quarried at the site meets the requirements for +68 PSV high specification aggregate (HSA), which is used where a high degree of skid resistance is required, including motorways and airport runway surfacing.

The anticipated programme is that extraction would be undertaken under a 24 year programme with phased restoration continuing for a further 7 years following cessation of extraction (end date for restoration is circa 2052/3). The phased restoration of the site will also be progressed in tandem with the quarry extraction process. Restoration will be achieved through backfilling the quarry void utilising quarry overburden, waste blast material and inert waste received at the wider Bryn Group site. The final restoration land management regime is anticipated to consist of a combination of elements including agricultural grazing, woodland and small copses, hedgerows, peatland and marshy grassland. The extraction rate is expected to be undertaken at approximately 111,200 tonnes per annum for each of the first 23 years with a reduction to 63,560 in the final year of extraction (year 24). Placement is anticipated to occur at a rate of approximately 55,600 tonnes per annum for the first 24 years with an increase to 166,800 tonnes per annum in the final 7 years (when extraction has ceased and the sole focus will be on restoration).

The phasing of extraction in the extended quarry area would be undertaken in six separate phases with works within the extended area starting in the south-eastern corner (phase one) and then sequentially moving in an anti-clockwise direction before finishing in the north-west corner with phase six.

The restoration would be undertaken in seven phases (A-G) starting within the existing quarry area and then following a broadly similar pattern to the anticlockwise extraction phases, noting however that most of the restoration phases cover larger areas encompassing both parts of the existing quarrying area together with areas of the quarry extension.

<u>Dimensions:</u> The application site area is 29 hectares in size.

Materials: Not Applicable.

<u>Ancillary development, e.g. parking:</u> New drainage systems and settlement ponds and Landscape bunds are proposed.

PLANNING HISTORY 2010 TO PRESENT 10/0429/RET - Retain and complete earthworks - Granted - 04/11/2010.

11/0224/FULL - Erect building and tanks to incorporate anaerobic digestion facility with associated plant, engineering and landscaping works - Refused - 08/12/2011.

11/0226/FULL - Provide permanent operation of materials recycling facility and erection of new building - Refused - 08/12/2011.

11/0227/NCC - Delete condition 13 of planning permission ref 10/0429/RET to remove requirement to reduce height of bund to 1 metre above the adjoining ground level - Granted - 08/12/2011.

12/0570/FULL - Extend existing quarry operations including new drainage system and settlement ponds, landscape bunds and associated works - Granted - 08/08/2013.

14/0226/FULL - Provide materials recycling facility (revision to approved material recycling facility reference 11/0226/FULL) - Granted - 14/07/2014.

15/0488/RET - Retain development previously approved under planning permission. 11/0224/FULL for the construction of an anaerobic digestion facility with changes to construction details relating to the position of the digestate tanks, digestate lagoon, surplus gas flare - Granted - 10/12/2015.

16/0069/COND - Discharge Condition 12 (external lighting), Condition 13 (wheel and road washing), Condition 14 (surface water drainage), Condition 15 (slurry pipeline), Condition 16 (landscaping), Condition 18 (construction method statement) and Condition 20 odour management) of planning permission 15/0488/RET (Retain development previously approved under planning permission 11/0224/FULL for the construction of an anaerobic digestion facility with changes to construction details relating to the position of the digestate tanks, digestate lagoon, surplus gas flare, silage clamp and associated works and to change the use of the existing in vessel compositing building to an anaerobic digestion reception building and an in vessel compositing facility) - Decided - 25/04/2016.

18/0085/NCC - Vary condition 8 of planning consent 15/0488/RET (Retain development previously approved under planning permission 11/0224/FULL for the construction of an anaerobic digestion facility with changes to construction details relating to the position of the d - Granted - 19/04/2018.

18/0843/NCC - Vary condition 08 of planning consent 18/0085/NCC (Vary condition 8 of planning consent 15/0488/RET (Retain development previously approved under planning permission 11/0224/FULL for the construction of an anaerobic digestion facility with changes to construction details relating to the position of the digestate tanks, digestate lagoon, surplus gas flare, silage clamp and associated works and to change the use of the existing in vessel compositing building to an anaerobic digestion reception building and an in vessel composting facility) to enable the continuation of restricted Saturday and Bank Holiday hours (which have been operated under for the past three years) to enable collections to take place on Sundays - Granted - 06/12/2018.

19/0011/FULL - Provide additional fire prevention measures including structures, storage tanks, engineering and associated works - Granted - 21/02/2019.

19/0275/NCC - Vary Condition 08 (Hours of operation) of planning consent 14/0226/FULL (Provide materials recycling facility (revision to approved material recycling facility reference 11/0226/FULL) to extend the hours of operation for utility providers - Refused -12/09/2019. 19/0276/NCC - Vary Condition 6 (Hours of operation) of planning consent 12/0570/FULL (Extend existing quarry operations including new drainage system and settlement ponds, landscape bunds and associated works) to extend the hours of operation for utility providers - Refused - 12/09/2019.

20/0140/COND - Discharge conditions 03 (Drainage), 04 (Trees) of planning consent 19/0011/FULL (Provide additional fire prevention measures including structures, storage tanks, engineering and associated works) - Decided - 09/04/2020.

20/0171/COND - Discharge conditions 6 (Resurfacing of access road) and 7 (Site Management Plan) of planning consent 19/0275/NCC granted on appeal reference number APP/K6920/A/19/3240193 (Vary Condition 08 (Hours of operation) of planning consent 14/0226/FULL (Provide materials recycling facility (revision to approved material recycling facility reference 11/0226/FULL) to extend the hours of operation for utility providers) - Decided - 09/04/2020.

20/0172/COND - Discharge conditions 09 (Resurfacing of access road) and 10 (Site Management Plan) of planning consent 19/0276/NCC granted on appeal reference number APP/K6920/A/19/3240204 (Vary Condition 6 (Hours of operation) of planning consent 12/0570/FULL (Extend existing quarry operations including new drainage system and settlement ponds, landscape bunds and associated works) to extend the hours of operation for utility providers) - Granted - 20/04/2020.

20/0293/FULL- Carry out engineering works to provide a lagoon and associated works and infrastructure - Granted -26-06/2020.

20/0479/FULL - Carry out engineering works to provide agricultural improvement work – Pending.

20/0937/FULL - Erect extension to existing milking parlour to provide covered feeding area – Pending.

21/0082/CLPU - Obtain a Lawful Development Certificate for the proposed provision of allotments for use by the local community, ancillary access and parking – Pending.

21/0226/FULL - Erect building over concrete yard space to provide additional feed storage, and to harvest rain water from the roofs and reduce the water run-off from the yards – Pending.

21/0383/FULL - Erect a farm building over concrete yard space to provide additional cattle housing and to harvest rain water from the roofs and reduce the water run-off from the yards – Pending.

21/0476/NCC - Vary condition 3 and remove condition 12 of planning consent 18/0087/NCC (Remove condition 12 of planning consent 14/0422/NCC (Vary condition 6 of planning permission P/04/1912 to extend the hours of operation on Saturdays until

16:00 and on Bank Holidays from 07.30 to 13.00) to enable the continuation of restricted Saturday and Bank Holiday hours) to enable the continuation of hours of operation – Pending.

<u>POLICY</u>

LOCAL DEVELOPMENT PLAN Caerphilly County Borough Local Development Plan up to 2021 - Adopted November 2010.

<u>Site Allocation</u>: The site is within the Mynydd Eglwysilan Special Landscape Area, partially within a Green Wedge designation and a sandstone safeguarding area.

<u>Policies:</u> CW3 (Highways), CW2 (Amenity), CW4 (Natural Heritage Protection), CW5 (Protection of the Water Environment), CW6 (Trees, Woodland and Hedgerow Protection), CW15 Locational Constraints, CW22 Mineral Safeguarding, CW23 Locational Constraints - Mineral Site Buffer Zones, MN1 Mineral Site Buffer Zones and SI1 (Green Wedges), SP8 (Mineral Safeguarding).

<u>NATIONAL POLICY</u> Planning Policy Wales, Mineral Planning Policy Wales, MTAN1: Aggregates, Regional Technical Statement for Aggregates.

Planning Policy Wales

5.14.23 Aggregates suitable for road surfacing construction and maintenance, where high specification aggregates are required for skid resistance, are of importance to the UK and significant resources occur in Wales. The UK and regional need for such minerals should be accorded significant weight provided environmental impacts can be limited to acceptable levels. The fundamental characteristics of these materials, which distinguish them from more general-purpose aggregates, are their ability to meet the stringent specifications required for road construction and repair and wherever possible high specification aggregates should be used for these purposes. Planning authorities should identify potential high specification aggregate resources and consider whether there is a need to protect these resources and potential rail connections to the resources from sterilisation.

5.14.47 Extensions to existing mineral working, whether they be time, lateral or depth extensions should be considered in the same manner as applications for new sites. Each application will need to consider the impact on the site as a whole and the wider surroundings and will need to be considered on its own merits.

5.14.48 The presence of an existing quarry should be a material consideration when considering a proposal for an extension. There may be benefits to extending a site in terms of shared infrastructure, for instance, as opposed to working a new greenfield site.

ENVIRONMENTAL IMPACT ASSESSMENT

Did the application have to be screened for an EIA? The application was accompanied by an Environmental Statement.

COAL MINING LEGACY

<u>Is the site within an area where there are mining legacy issues?</u> Yes, the application site falls partly within the defined Development High Risk Area.

CONSULTATION

Rights Of Way Officer - There are two public rights of way in the area of the proposed: Footpath 160 Gelligaer abuts the South-Western boundary and Bridleway 181 Gelligaer abuts the South-Eastern boundary.

It is recommended that conditions be added to any permission to safeguard these rights of way.

The Coal Authority - No objection subject to informative note to highlight Coal Mining legacy issues.

Ecologist - We recommend the inclusion of 3 No. planning conditions to secure biodiversity conservation and enhancement on site.

Mr R Jones - The Welsh Government as highway authority for the A470 trunk road does not issue a direction in respect of this application.

Transportation Engineering Manager - CCBC - Have considered the submitted information and raise no objection as on balance given the development has been in existence for a number of years, without a detrimental impact upon the highway and that the quantum of material currently being imported/exported from the site will continue to be limited.

Provide planning conditions to address detailed highway considerations.

Senior Engineer (Land Drainage) - It is recognised that NRW are the responsible organisation in relation to the discharge of surface from the site and they have indicated that a Discharge Permit will be required. The standard of water quality at the point of discharge will therefore be set by NRW. Whilst NRW have statutory responsibilities for many aspects of the activities which form carried out as part of the quarrying on the site there is a degree of overlap in the areas of responsibility with reference to this development.

Have concerns regarding the adequacy of the existing settlement lagoons and water quality.

Advises that two planning conditions are recommended to be imposed to address Quality of Water leaving the site and drainage restoration proposals.

Natural Resources Wales - The Nelson Bog Site of Special Scientific Interest (SSSI) is hydrologically linked to the application site. The habitats of special interest within the Nelson Bog SSSI are reliant on hydrological quantity and quality. Changes to either may be detrimental to the special interest of the site and could cause damage to features of the SSSI.

We recommend you should only grant planning permission if you attach NRW recommended conditions to the permission.

We are of the view that should the matters in the conditions be satisfactorily addressed, such that appropriate systems and controls are in place, maintained and monitored, these should be sufficient to prevent detrimental impacts to the SSSI.

Heritage And Placemaking Officer - No fixed permanent structures or buildings are proposed as part of this development that could potentially have an adverse impact upon the settings of the Historic Assets identified in the Heritage Statement submitted with this application.

The phased restoration of the site will be progressed in parallel with the proposed extraction. The restoration works will be completed 7 years following the completion of the mineral extraction. It is proposed to restore the land for agricultural purposes in the longer term, which is supported.

I have no objection in principle to an extension to the quarry. I remain concerned about the lack of consideration given to the grade I listed building in the near vicinity, i.e. Llancaiach Fawr Manor House only 1.35ks to the W and the lack of screening to the grade II listed Gelliargwellt Uchaf Farmhouse and garden walls, details of which should have been submitted as part of this application.

Public Health Wales - Raised queries in respect of air quality monitoring. Following receipt of additional short term modelling still have queries but advise that these present a reassuring picture of ambient air quality and that there should not be significant short-term impacts providing proper controls and mitigations measures are in place.

Recommend air quality monitoring be conditioned.

Merthyr Tydfil County Borough Council - No objections.

Chief Fire Officer - No objection, provides advice for developer.

Dwr Cymru - Provide standard advice for applicant.

Glamorgan-Gwent Archaeological Trust - There is no information to suggest that (apart from the Gelliargwellt Uchaf Farm house and beebole range) that any other archaeological features or structures are present in the immediate application area.

It is unlikely that significant archaeological remains will be encountered during the course of the proposal. Raise no objection to the positive determination of this application.

Health & Safety Executive - This application does not fall within any Health and Safety Executive (HSE) consultation zones. There is therefore no need to consult HSE on this planning application and HSE has no comment to make.

ADVERTISEMENT

Extent of advertisement: The application was advertised by way of neighbour notification letters, site notices and a press notice as the application is a major application submitted with an accompanying Environmental Statement.

<u>Response:</u> A petition including 495 signatures titled "Petition against Bryn Group expansion" was received by the Local Planning Authority. Representations have also made reference to an online petition on www.change.org against the proposal which at the time of writing this report appeared to have 1116 signatories.

Further representations objecting to the application from Cllrs Cushing, Gair and Parry were also received.

182 representations were also made which comprises of 100 objections, 81 supportive comments and 1 representation which could not be identified as either wholly supportive or objecting. A number of objectors made several representations which have not been included in the totals.

287 Proforma letters of support were also received in respect of the application.

<u>Summary of observations:</u> The objections raised can be summarised as follows:

Dust / Air Quality Can't sit in garden or open windows or leave washing out or have to rewash Impact on School and Children's health Noise Odour Issues Adverse Impact on resident's Health (Physical and mental wellbeing including stress) and quality of life and human rights Will lead to an Increase in blasting and associated vibration, Lack of notice for blasting, blasting limit too high Adverse impacts and damage to surrounding residential properties from Blasting

Adverse Traffic Impacts including from HGVs

Impact on archaeology

Visual Impact

Pest/Vermin problems

Impact on Wildlife (including bats, lapwings, snipe, woodcock, ducks, newts, pee wits, red kites and frogs and their ponds)

Adverse impact on SINCs

Proximity of extended quarry to existing residents/settlements (Quarry too close to residents) and possible future encroachment

Property devaluation

The CCBC's LDP minerals policy includes a 250m buffer zone as a minimum allowed Effect on Conservation Area, Heritage/Tourism (including Llancaiach Fawr)

Contamination of the ground and bund with plastic waste and animal waste

We cannot know what they will use to backfill this quarry in later years

Cumulative effect of activities at Bryn Group are unacceptable

Misleading conduct of Bryn Group in media/press releases

Loss of Common

No benefits to local community

Company broken law numerous times

Raise concerns over the honesty/integrity of the planning process if application is granted as the Council use the site for Waste Management

Local Residents homes and communities should be respected and treated with a priority over this quarry

Bryn Group carry out works and then apply for retrospective planning, operates outside permitted hours

Allege that Bryn group threatened staff with their jobs if they don't support the application and get friends and family members to do the same

Urge councillors to reject application

Blocking a public rights of way with the bund

This place needs to be closed down not extended

Just for the financial benefit of applicants

No safe or secure fence to keep people out of quarry

CCBC ignores residents

Impact on Ecology, habitats and biodiversity, landscape and heritage would be much greater than acknowledged in the Environmental Statement

Contrary to the Council's duty under the Wellbeing of Future Generations (Wales) Act 2015

The Pre-Application Consultation and conclusions was flawed

The area around the application site has a low environmental capacity to absorb a further 24 years of quarrying

The argument put forward about the scarcity and quality of the High Specification Aggregate is not compelling enough

Extension of this quarry is not justified in the sensitive location

Impact on Coal workings, Historic mining records are not complete and there is a risk of subsidence/sink holes

The Transport Assessment has not taken into consideration the Ty Du Farm development in Nelson

The supportive comments received are summarised as follows:

Provides direct employment and contributes to local economy Will safeguard jobs in companies that trade with and provide services to Bryn Group

Quarry provides an essential product for roads & buildings not just locally but on a national level and is important for UK infrastructure and UK economy

Impacts are acceptable

Company supports local community groups

This project is essential to Caerphilly Borough as provides materials for reactive works by Welsh Water help maintain water supplies

Local Supply of quarry products helps keep costs down for customers and reduce carbon footprint

Will secure a long term sustainable supply of materials

Very good business. How would we get rid of rubbish if we didn't have this huge recycling company going

Proposed conservation work will enhance the local environment

SECTION 17 CRIME AND DISORDER ACT

What is the likely effect of the determination of this application on the need for the Local Planning Authority to do all it reasonably can to prevent crime and disorder in its area? It is not considered that crime and disorder will be materially affected by the development.

EU HABITATS DIRECTIVE

<u>Does the development affect any protected wildlife species?</u> Based on current evidence, this is unlikely to be a significant issue in this case, but an advisory note will be attached to the consent and sent to the applicant as a precautionary measure.

COMMUNITY INFRASTRUCTURE LEVY (CIL)

Is this development Community Infrastructure Levy liable? Not applicable.

<u>ANALYSIS</u>

<u>Policies:</u> Planning Policy Wales (which incorporated and updated advice previously contained within Mineral Planning Policy Wales) sets out the over-arching land use planning policy guidance of the Welsh Government in relation to mineral extraction and it is a material consideration in determining planning applications for mineral development. The guidance seeks to strike a balance between the need for minerals to support our way of life and the need to protect the environment and the amenity of local communities.

The guidance sets out the key principles of sustainable mineral development as being to provide mineral resources to meet society's needs and to safeguard resources from

sterilisation; to protect areas of importance to natural or built heritage; to limit the environmental impact of mineral extraction; to achieve a high standard of restoration and to encourage efficient and appropriate use of minerals. These principles have been translated into the policies in the Caerphilly County Borough Local Development Plan up to 2021 - Adopted November 2010.

Minerals Technical Advice Note1 (MTAN1): Aggregates

This MTAN sets out detailed advice on delivering the government's minerals policy, including advice on demand, supply and reducing the impact of aggregates production.

Regional Technical Statement

The Regional Technical Statement (RTS) for the South Wales Regional Aggregates Working Party area examines demand and supply across the region and sets out recommendations for each county borough council in order that sufficient aggregates are provided in the most sustainable way. The concept of environmental capacity is used to direct mineral working to the least intrusive sites.

The RTS undertakes apportionment on a sub-regional basis, with areas determined by looking at patterns of supply and representing distinct market areas. Consideration has been given to the distribution of planned housing activity, environmental capacity, proximity and transport networks. Caerphilly, as part of the Cardiff City sub-region, has a required apportionment of 13.4 mt for crushed rock over a 25 year period, compared with existing permitted reserves of 31.3 mt as of the end of 2016, equating to a landbank of 58.5 years.

It is however noted that an earlier planning permission for part of the quarry (12/0570/FULL) considered the issue of the Landbank which at the time was more than 60 years and considered that the nature of the High Specification Aggregate product produced was sufficient justification for approval.

Para. 49 of Minerals Technical Advice Note (MTAN) 1 takes the position that mineral planning authorities (MPAs) should consider whether there is justification for extensions to existing sites where landbanks provide for more than 20 years supply, and that these should not be permitted except in rare and exceptional circumstances. However, these may be justified where supply of an aggregate of a particular specification is clearly demonstrated.

Para. B60 of Appendix B (South Wales) of the RTS states that

"pennant sandstone resources are widespread within the (Cardiff City) sub-region" and "may offer prospects for future resource development...particularly in the case of extensions to existing quarries. In terms of proximity to export markets, these offer greater benefits than those further west". MTAN 1 requires that the potential use of all waste materials that are available in the locality be fully considered in environmental statements submitted as part of any planning application, in order to ensure that any opportunity to use waste materials is fully assessed before further extraction of natural resources is permitted.

In terms of alternative sources of aggregates, recycled aggregates from construction, demolition and excavation wastes are likely to be available locally. However, Bryn Quarry is a specialist facility producing a high-specification product with specific end uses. Substantial quantities of colliery spoil are understood to exist above Bedwas, Machen and Llanbradach, but these are generally remote from transport links and therefore difficult to utilise effectively. Moreover, previous efforts to obtain planning permission for the removal of tips in Machen have been refused.

MTAN 1 states that granting extensions to quarries where there is already an adequate landbank may be justified

"where supply of an aggregate of a particular specification is clearly demonstrated".

South Wales is the nearest source of supply of High Specification Aggregate (HSA) to The Midlands, South and South East England, and while Welsh Government guidance seeks to encourage self-sufficiency and sustainable mineral development, HSA is a national strategic resource with limited occurrences and it provides essential materials to maintain a safe highway network.

Sources of rock meeting the necessary levels of resistance to polishing, durability and strength to be used as HSA are limited within the UK as a whole. A report was prepared for the government in 2004 (Capita Symonds: The Sustainable Use of High Specification Aggregates for Skid Resistant Road Surfacing in England) which found that there were relatively few areas in the UK where the rock formations held the necessary characteristics and which were not constrained by being in areas remote from markets or in areas where extraction would be environmentally unacceptable. The report also concluded that

"optimum combinations of strength and resistance to polishing are found in a limited number of formations, foremost among which are the Carboniferous "Pennant" Sandstones of South Wales".

While Bryn Quarry was originally permitted for a different purpose it has previously been accepted under permission 12/0570/FULL that the need for High Specification Aggregates (HSA) from the quarry was in accordance with paragraph 49 of MTAN1.

The current application has been supported by correspondence from Tarmac and Hanson. Tarmac advise that a reserve of high specification aggregate at Hafod Quarry in Abercarn is sterilised as a result of unsuitable, poor quality materials above the +68 PSV product and were unable to operate due to high costs associated with the need to remove a significant amount of overburden materials. They advise that Bryn quarry is strategically important to Tarmac's business as a supplier of High PSV asphalt within the UK. A further submission from Hanson Asphalt states that whilst Hanson does have its own source of +68PSV aggregate, reserves at their Craig Yr Hesg Quarry are almost exhausted and it is becoming increasingly difficult to produce the required volumes of +68PSV that the market now demands. Hanson advise that the only suitable alternative supply of aggregate that meets the required technical specification of a +68PSV aggregate for use in asphalt would be from Ireland. They raise concerns in terms of cost and carbon footprint with this alternative sourcing. It is noted that the RTS statement indicates potential other HSA quarry suppliers within Wales. Notwithstanding this fact it appears that there are constraints on the production of HSA stone from the nearest producers. Therefore it is considered that the proposal is in accordance with paragraph 49 of MTAN 1.

Principle of the development

Policy CW15 recognises that mineral development needs to take place in the countryside since minerals can only be worked where they occur. Therefore, in principle, the development accords with the development plan providing that it is acceptable in all other respects. The proposed extension to the quarry working area falls within the designated Mineral Site Buffer Zone under Policies MN1 (Minerals Site Buffer Zones) and CW23 (Locational Constraints - Minerals Site Buffer Zones) and the separation distance to surrounding residential properties (unconnected with the applicants) would be in excess of the 200m distance advised in MTAN1.

Amenity impacts

Noise

An Environmental Noise Impact Assessment has been carried out by Hunter Acoustics based on the proposals. Noise sensitive properties (NSP) have been identified at Top Hill Farm, Greenacres Bungalow, Claerwen Housing Estate, Llancaiach Isaf and Brynheulog Street/Cefn Llwynau Street/Trosnant Crescent.

Results of baseline monitoring carried out as part of previous environmental noise impact assessments at the Site in 2010 and 2011 have been used to set limits at nearest noise sensitive receptors. Typical background noise levels taking into account the farm, quarry, materials recycling facility and in-vessel composting facility, varied from 31.5 decibels to 41 decibels. MTAN 1 paragraph 88 states that during daytime (07.00 - 19.00 hours) noise levels above 55dB(A) may cause serious annoyance. Where background noise levels are less than 45dB(A), noise levels should not exceed background levels plus 10dB(A). Night time (19.00 - 07.00 hours) noise should not exceed 42dB(A) although it is not proposed to carry out quarrying operations during the night time.

The noise survey concluded that, with the exception of Greenacres, which is within the control of Bryn Quarry Noise map models indicate that based on a worst case 1hr

daytime period, proposed noise level limits should be met at all NSPs and that excluding Greenacres, the predicted noise levels at sensitive properties ranged (within the phases of development) from 37dB(A) at Llancaiach Farm to 51dB(A) at Claerwen.

The Council's Head of Public Protection has reviewed the noise assessment and has raised no objection subject to planning conditions.

Air Quality

Dust is a generic term to describe particulate matter which may be found on the ground or other surfaces but which can become airborne to disperse in the atmosphere before returning to a surface. It is produced at mineral extraction sites during soil stripping operations, excavation of the mineral, processing operations and during haulage. Particles of less than 10 microns can enter the respiratory system and may be associated with a range of effects on human health, including those on respiratory and cardiovascular systems. MTAN 1 states that the potential impact on health must always be considered in relation to proposals for aggregates extraction.

The Environmental Statement air quality and dust chapter assesses the likely significant effects of the Development on the environment in respect of Air Quality. An assessment has been undertaken using modelling and included baseline monitoring at the nearest residential properties to the proposed extension between November 2018 and October 2019. The particle monitoring included the health related fractions PM10 and PM2.5 along with wind speed and direction, to help determine the contribution from the existing quarry and materials recycling facility.

The worse cast predicated air pollution is that annual mean PM10 is predicted to increase in Penybryn by 5% (from a baseline of 15.7ug/m3 to 17.7ug/m3 annual mean) and PM2.5 by 1% (from a baseline of 7.9 ug/m3 to 8.3ug/m3 annual mean). All changes in PM10 and PM2.5 at sensitive receptors have been graded as negligible within the chapter. This is compared to a Wales limit value (annual mean) of 40ug/m3 for PM10 and 25ug/m3 for PM2.5.

The predicted increase in the annual mean levels of PM10 and PM2.5 as a consequence of the Development has been classified as negligible significance at all sensitive receptors considered within the study area in terms of the IAQM/EPUK assessment framework. These predictions ignore any reduction achieved by mitigation and are therefore likely to be pessimistic. Following comments from the Health Board additional information was supplied in terms of short term air quality and these results indicate that the impacts from the proposed quarry extension are highly unlikely to cause any exceedance of the short-term air quality objective.

The Council's Head of Public Protection has assessed the submitted information and has raised no objection subject to the imposition of conditions to mitigate impacts on existing residential receptors.

Ground vibration

Sandstone is a hard rock that generally requires to be extracted by blasting. When an explosive charge is detonated in a borehole, pressure waves are generated in the surrounding rock. In quarrying operations the blasting is designed to remove a given quantity of rock in a controlled manner by utilizing the pressure waves to cause sufficient displacement in the rock face to break out the rock. The greatest part of the energy from the blast is absorbed in creating mass movement and in direct release to the atmosphere. Some energy, however, escapes to cause vibration in the surrounding rock and when this happens it travels through quickly and diminishes over time and distance like ripples on a pond. Ground vibration is measured in three planes at any one location as peak particle velocity (PPV).

Studies in the USA, Canada, Sweden and the UK have indicated that within normal frequency range associated with blasting, structural damage may be caused at vibration levels exceeding 50 mm/sec PPV. Minor cosmetic damage such as plaster cracks may occur at levels exceeding 12mm/sec. MTAN 1 recommends that the maximum level of ground vibration at sensitive locations should not exceed 6mm in 95% of all blasts measured over a 6 month period, and that no individual blast should exceed 10mms-1.

However, the previous quarry permissions were subject to a more stringent condition, which required that 95% of blasts should not give rise to vibration levels of more than 4mm/sec measured over 6 months and that no blast should exceed 8mm/sec. Officers have monitored vibration from existing quarry blasts at the site and have found that 2mm/sec PPV is rarely exceeded, and blasts often range between 1-1.7mm/sec PPV. The applicant has committed within the submitted information to undertake future blasting from the extended quarry in line with the previous condition requirements and noting the levels of previous blasting from the existing quarry area it is anticipated that even with the closer proximity to residents from an extended quarry that the proposed limits which are tighter than national policy requires is likely to be achievable. Therefore it is recommended that any permission granted be subject to a condition restricting PPV to 4mm/sec and 8mm/sec.

Landscape and Visual impact

The Council's Landscape Officer has reviewed the submitted Landscape and Visual Assessment (LVA) and considers there is unlikely to be any significant medium and long term adverse effects upon the landscape character of the study area providing perimeter mounding, along with site wide restoration is implemented, including planting / seeding design and habitat creation. The construction phase and operational phases are expected to have the largest effect on the landscape character area, however, this should be, with phasing, short to medium term and diminished with the provision of the seeded screening perimeter mounds. Mounds once planted will assist to integrate the site into the landscape character areas and SLA and with mitigation should not be significant. It is however, seen as essential that in order to do so and prevent these

mounds being seen as contrived, that their gradients are gentle, established with grass and quickly followed with the planting.

The visual effects on sensitive receptors notably residential areas adjacent to the site and users of adjacent Public Right of Way will be limited primarily to the construction period. Although significant during the construction period of the mounds, this will be temporary and short term and limited primarily to users of the adjacent Public Right of Way and properties immediately adjacent to the site. This is largely limited to a small number of properties afforded views of the site from the southern edge of Gelligaer and east of Penybryn. Adverse visual effects on these local sensitive receptors should reduce as the proposed construction of mounds and associated landscaping establishes and matures, thus integrating and reducing the short term adverse visual effect.

The extended quarry area appears to slightly overlap the green wedge designation (SI1 Gelligaer, Penybryn and Penpedairheol), although the remainder of the application area that falls within it would be subject to the proposed screening bund and peat habitat area. It is not considered that a small encroachment into this particular green wedge, which serves to protect the open nature of the land between Gelligaer and Penybryn, would be of detriment to its overall integrity.

The proposal has also been considered against policy CW4 (Natural Heritage Protection), which requires that proposals conserve and, where appropriate, enhance the distinctive characteristics of such designations. The existing quarrying operation already falls within the Mynydd Eglwysilan Special Landscape Area. Whilst the proposal seeks an extension of the area to be worked, it also proposes the restoration of the existing quarry area. In net terms, therefore, the impact upon the character of the Special Landscape Area is likely to be negligible.

Members are advised that the broad principle of bund screening has been established through earlier planning permissions (including 17/0973/FULL) with comments and oversight from the Landscape Officer and therefore it is considered that the proposals contained within the current application are reasonable and appropriate and finalised details can be achieved through conditions as required by the Landscape Officer to enable detailed discussions on planting and form.

It is noted and acknowledged that concerns have been submitted related to existing works carried out to provide part of the bund which has been raised in objection and subject to local publicity. This involved the contamination within the bund which has been subject to investigations including by Natural Resources Wales. Natural Resources Wales advised the Local Planning Authority that they served a Section 59 Notice to remove the plastic contaminated compost from the landscaping bund and the majority of this work has been undertaken.

The Bryn Group website includes a news article where Alun Price (Managing Director of Bryn Group) is quoted as saying

"Our neighbours are justifiably angry at the contamination found in some consignments of compost used atop the quarry bund, and we have and continue to apologise unreservedly for that. We hope they will find assurance from this detailed independent study that found the structure of the bund is not contaminated, as many of them believe, and is in fact properly constructed. There was clearly a failure in the physical sifting ("screening") and quality control systems in place for our compost, but we assure you that it was not deliberate. With advice from NRW and our advisors, we have taken steps to identify and resolve the issue and have already improved our processes with the addition of a new screening machine and extra quality assurance checking. We will now work hard and swiftly to remediate the surface of the quarry bund to remove the areas of contamination, so that it can be landscaped and planted to improve both the visual impact and its shielding properties."

The issues surrounding the contamination of material within the bund is undoubtedly regrettable but from the statements provided by both Natural Resources Wales and Bryn Group show this matter is being addressed and indications have been given from Bryn Group that revised processes and additional equipment has been adopted which provides some reassurance that future bund works can be undertaken without such problems reoccurring.

Ecology.

Part 1(6) of the Environment (Wales) Act 2016 imposes a duty on a public authority to seek to maintain and enhance biodiversity in the exercise of functions in relation to Wales, and in so doing promote the resilience of ecosystems, so far as consistent with the proper exercise of those functions.

The Site is dominated by marshy and semi-improved grassland over deep peat, which is where most of the Development will be located. Other habitats include drystone walls, standing and running water, hedgerows, improved grassland, tall ruderal vegetation, scattered scrub, and ephemeral/short perennial vegetation.

The applicants have carried out ecological surveys including an Extended Phase 1 Habitat Survey, Botanical Survey of the Waun Rydd SINC, Survey for Great Crested Newt and Lapwing Survey.

There is one statutory designation within 2km of the site which is the nationally important Nelson Bog SSSI approximately located 300m to the south-west of the Site.

A further 16 Sites of Importance for Nature Conservation have been identified within the Biodiversity chapter of the Environmental Statement as being within 2km of the site. SINCs are local designations. The Waun Rydd SINC is located adjacent to the site boundary.

Overall the assessment concludes that impacts on the Nelson SSSI is likely to be negligible and the impact on SINCs are also likely to be negligible without further mitigation measures.

A Great Crested Newt Survey was undertaken and found no evidence of the species concluding that Great Crested Newt are considered to be absent on-Site and within 500 m of the site boundary. The Site is considered to be of importance for birds, invertebrates, reptiles and common amphibians at a site level.

The Environmental Statement identified the main likely significant effects during the extraction phase are habitat loss, degradation and fragmentation, and disturbance or displacement of animals and birds. The following activities have also been identified as having potential to cause these significant effects:

Digging / soil stripping of existing overburden, requiring removal or disturbance of existing vegetation, dry stone walls and soils

Pollution by chemicals associated with the use of heavy plant or mobilisation of suspended solids resulting in toxic effects to plants

Removal of hedgerows; and

Visual, noise or vibration related disturbance from vehicles / heavy plant, lighting and digging.

The site restoration proposals include three areas for the deposition of peat extracted from the quarry extension area. These will be connected to surface water lagoons and water levels within the peat controlled via penstocks. The peat cells are intended to retain the existing peat resource (avoiding carbon release) but will also offset the loss of marshy grassland through the creation of approximately 5.82ha of new peatland habitat. The north-western cells are included in the landscaping for the consented screening bund. The depth of peat in the cells has been indicated as likely to be between 1m and 2.5 m.

Based on experiences gained from another Welsh site the applicant's ecologist advises this is likely to result in the establishment of blanket bog vegetation and/or mire vegetation of higher quality and ecological value than the agriculturally improved habitat to be lost.

However whilst the three peat cells will offset the total habitat loss, the positioning of the cells is such that the largest of the three, positioned at the eastern end of the existing quarry, is isolated from the other cells and habitats on the landscape bund by agricultural grassland. This will result in reduced habitat connectivity between the designated sites to the north and south of the Site.

The assessment advises that overall, in the absence of further mitigation, the loss of marshy grassland will result in a permanent adverse effect of significance at the Local level.

To address this adverse impact it is proposed that the restoration plans include a corridor of new wetland habitat to restore connectivity between the Waun Rhyd SINC and Nelson Bog SSSI. It is considered that Landscaping plans can be finalised with the Landscape Officer and Ecologist to provide a visually acceptable restoration to provide enhanced habitat connectivity. A planning condition requiring details of finalised Landscaping and hedgerow enhancement are proposed to be included.

Whilst there will be a minor adverse effect on the disturbance / displacement of birds (including waders) and other wildlife during the operations phases, following restoration it is anticipated to result in a minor beneficial effect resulting from habitat creation (including provision of new habitat for lapwing) and long-term management for the peat and habitats, ponds and ditches, reptiles and invertebrates.

The Council's Ecologist has reviewed the submitted information and raises no objection recommending planning condition to secure biodiversity conservation and enhancement on site.

Hydrology/Hydrogeology

The submission has included detailed Hydrology information which has been reviewed by both Natural Resources Wales and the Council's Land Drainage Officer. The existing quarry operation has a dewatering process and existing lagoon system and it has been acknowledged by all parties that the proposed extension of the quarry will require additional measures to ensure there are no adverse impacts on the water environment particularly noting the hydrological linkages to environmental sensitive sites most notably the SSSI. It is proposed that planning conditions to require a full scheme of drainage measures is submitted and agreed prior to the quarry extension being brought into use and subject to agreement of these measures the proposal would accord with Policy CW5 (Protection of the Water Environment).

Heritage, Archaeology and Conservation

It is considered that the proposal will not have a detrimental impact on the closest Listed Buildings (Gelliargwellt Uchaf Farmhouse and Bee-holes) and that no other Listed Building (including Llancaiach Fawr and the adjacent barn) will be unacceptably impacted by the development. The consultation response received from Glamorgan Gwent Archaeological Trust indicates that it is anticipated that there will not be an impact in terms of known Archaeology and the application site is sufficiently separated from the Gelligaer Conservation Area to ensure its character and appearance is preserved by the development.

Traffic and Highway impacts

In terms of the impact of Traffic and the Highway impacts it is noted that the proposed development would maintain the existing levels of traffic already in place from the quarry and would therefore not lead to an increase in daily movements to/from the site.

On this basis the Transportation Engineering Services Manager has raised no objections to the development subject to planning conditions being imposed which restrict daily exportation and importation of stone and waste materials for fill, require cleaning of vehicles prior to entering the public highway and also restrict the number of vehicles laden with minerals to leave the quarry during school run hours and lunchtime during term time.

In response to a weight restriction Traffic Order put in place on the Shingrig Road Bridge at Nelson the applicant submitted a technical note which indicates that an alternative route (A470/A4059 4-arm roundabout near Abercynon - A472 towards Treharris - A472 towards Tredomen - Penallta Link Road - Penallta Road to Gelligaer -Church Road onto Gelligaer Road - Bryn Quarry access) has sufficient capacity to accommodate all HGV traffic associated with Bryn Quarry.

It is considered that with the requested conditions to address highway considerations that the proposal would accord with Policy CW3 (Design Considerations - Highways).

Legal Agreement

It is noted that previously legal obligations have been agreed with the developer in respect of a Section 106 agreement associated with the consent for the bund and also a variation of condition application (17/0971/NCC) in order to secure proposed peat mitigation measures, to secure monitoring of water levels within the SINC and to set trigger levels for further mitigation to protect the characteristic features of the SINC. This may include financial measures, for example a bond, to ensure that the peat mitigation measures can be completed if, for some reason, the operator fails to comply. It is considered that an updated Section 106 agreement based upon the previous agreement be sought reflecting the new proposal as well as the timescales of the revised extraction and restoration period and entered into if members are minded to approve the application.

Comments from Consultees:

Gelligaer Community Council advised that they unanimously objected to planning application Case Ref 20/0702/FULL for the retention of, and proposed extension to the quarry at Gelliargwellt Uchaf Farm on the following grounds:

1. Dust - local residents are having to endure the nuisance of increased visible dust on their clothes, cars, windows of their properties and on furniture throughout the inside of their homes which is causing much distress.

2. Noise - residents are having to endure loud noise from machinery and blasting at the site, and whilst industrial noise has controls in place, agricultural has none and it is nigh on impossible to distinguish between the two.

3. Environmental - the development has a direct negative impact on the natural habitat. Biodiversity is reduced when existing organisms in the habitat are displaced or destroyed.

They concluded that gradual incremental planning applications have resulted in this development encroaching closer to just within 300m of people's homes. The dust, noise and environmental damage does not affect just one home but a whole estate. It contributes to considerable hidden suffering, with increased levels of stress, anxiety and depression experienced, which can lead to long term physical health conditions. The residents have a basic right to quiet enjoyment which this development does not allow. The Public Rights of Way Officer has recommended a number of planning conditions to protect existing rights of way which are close to the site. It is however considered that separate legislative powers exist in respect of public rights of way and to avoid duplication of powers the comments will be provided to the applicant as informative advice.

In relation to the Heritage Officer's comments about the lack of consideration of Llancaich Fawr (Grade I listed Llancaiach Fawr Manor House and Grade II listed adjacent barn) which is located approximately 1.35km from the application site a Heritage Addendum was prepared and submitted by the applicant. This considered the impact on Llancaiach Fawr and in particular commented "The manor house is set more widely within enclosed fields and woodland creating a largely rural setting. The manor has no functional or associative relationship with the application site, nor does it have any visual linkages through designed or incidental long-distance views that contribute to its significance. By the virtue of their distance from the site, intervening built form, topography and landscape features, it is not considered that the site makes any contribution to the significance or setting of Llancaiach Fawr Manor House and barn."

The addendum went on to consider the Impact of the development as "Acknowledging that setting is not limited to visual effects. It is clear, that Llancaiach Fawr Manor House has an enclosed immediate setting with a clearly defined curtilage to the manor complex. The entrance to the property runs north to south and is lined by mature trees, providing screening to the east. Within the wider setting of the assets there is intervening woodland and modern industrial buildings which separate the assets from the Site. In addition, the assets are set c.50m lower than the level of the site, which prevents long distance views towards the site. By the virtue of their distance from the site, intervening built form, topography and landscape features, it is considered that the proposed development would have a neutral impact on the significance or setting of the historic assets." It is considered that the impact on Llancaiach Fawr from the development proposed would be acceptable.

In respect of a further matter raised by the Conservation Officer related to the impact of the development on the closest listed buildings (Gelliargwellt Uchaf Farmhouse, Grade II listed and Stone Garden Wall with Bee-Boles, Grade II listed) the addendum submitted reaffirms that the conclusions in the submitted heritage statement remain valid. It is considered that the setting of the farmhouse and wall has already been

impacted by previous development (in particular the recycling operation) and the proposed quarry extension will be adequately screened by existing landscaping and additional planting is not required to preserve the Listed Building and its setting.

Comments from public: - Dust / Air Quality.

Can't sit in garden or open windows or leave washing out or have to rewash. Impact on School and Children's health.

The application submission has included monitoring and modelling for air quality and provisions are made for ongoing monitoring of dust and air quality during the proposed development including the restoration phases of the site following the cessation of extraction. The proposal is considered to have an acceptable impact on all surrounding receptors.

Noise.

The application submission has included an assessment of noise impacts and this has been found acceptable. A Planning condition to require agreed noise levels are not exceeded is proposed.

Odour Issues.

It is not anticipated that the quarrying operation will generate significant impacts in terms of odour. The issue of odour from other activities of Bryn Group (for example farming and recycling) would be matters to be addressed separately from the consideration of this application.

Adverse Impact on resident's Health (Physical and mental wellbeing including stress) and quality of life and human rights.

Impacts in terms of dust and noise have been addressed above. It is not considered that with the safeguards recommended in terms of dust and particulate monitoring that there would be any unacceptable impacts on health, quality of life or related human rights.

Will lead to an Increase in blasting and associated vibration, Lack of notice for blasting, blasting limit too high.

Adverse impacts and damage to surrounding residential properties from Blasting.

As considered in the report above the blasting/vibration levels would be restricted in line with the existing permissions for quarrying at the site. The level of vibration (PPV) contained within the planning condition is more onerous than national guidance (MTAN1) and below the recognised threshold for where damage to property may occur and is therefore considered to have an acceptable impact on neighbour amenity. The matter of notice period for blasting would be a matter for the applicant to address.

Adverse Traffic Impacts including from HGVs.

The proposal would continue the existing level of traffic in terms of HGV movements and the Transportation Engineering Manager has offered no objection to the development subject to conditions to restrict the quantum of minerals that can leave the site on a daily basis and further restrictions related to time periods to accord with school term dates.

Impact on archaeology.

The Council's Archaeological advisor (Glamorgan Gwent Archaeological Trust) has raised no concerns in respect of the impact on archaeology.

Visual Impact.

Subject to conditions and finalised restoration plans it is considered that the development will have an acceptable Visual Impact on the area.

Pest/Vermin problems.

It is not considered that the proposal for the quarrying operation and extension would itself lead to a material risk of pest/vermin.

Impact on Wildlife (including bats, lapwings, snipe, woodcock, ducks, newts, pee wits, red kites and frogs and their ponds).

The proposed development would impact some habitat and wildlife during the excavation phases however following restoration it is considered that it is anticipated to result in a minor beneficial effect resulting from new habitat creation.

Adverse impact on SINCs.

The SINCs and indeed a SSSI have been considered as part of the assessment submitted with the application and with the proposed restoration planned, no unacceptable impacts on the designations will occur.

Proximity of extended quarry to existing residents/settlements (Quarry too close to residents) and possible future encroachment.

The proposal would maintain a sufficient buffer to existing residential which exceeds the 200m required under MTAN1. Any future applications would be considered at the time they are submitted in accordance with national and local planning policy.

Property devaluation.

Devaluation is not a material planning consideration.

The CCBC's LDP minerals policy includes a 250m buffer zone as a minimum allowed.

The proposal accords with the Local Development Plan's mineral policies including buffer zone.

Effect on Conservation Area, Heritage/Tourism (including Llancaiach Fawr).

The proposal is not considered to have any unacceptable impacts on the Gelligaer Conservation Area, Heritage Assets or Tourism.

Contamination of the ground and bund with plastic waste and animal waste.

As detailed earlier in the report the issue of bund contamination has been investigated with NRW serving notice on the applicant and removal of unacceptable material has commenced.

We cannot know what they will use to backfill this quarry in later years.

The application documents state that restoration will be achieved through backfilling the quarry void utilising quarry overburden, waste blast material and inert waste. This is considered to be acceptable in human health terms.

Cumulative effect of activities at Bryn Group are unacceptable.

In assessing the application regard has been had to the existing lawful operations of Bryn Group which includes recycling, farming and anaerobic digestion facilities as well as the existing quarry operation. The proposed extension will not increase traffic movements of HGVs and will be subject to similar restrictions as the existing permissions. It is not considered that the cumulative impact is unacceptable.

Misleading conduct of Bryn Group in media/press releases.

No specific details have been provided and this is not considered a material planning consideration.

Loss of Common.

The land comprising the application site is within private ownership and is not common land. Following final restoration the site would return currently inaccessible quarry land to countryside and as such it will not result in a permanent loss of common.

No benefits to local community.

This is the personal view of the objector.

Company broken law numerous times.

No specific details have been provided and this is not considered a material planning consideration.

Raise concerns over the honesty/integrity of the planning process if application is granted as the Council use the site for Waste Management.

The planning application has been subject to normal publicity procedures and planning processes and the application has been reported to Planning Committee in a transparent manner. The Council has established separation of functions to ensure probity in the planning process.

Local Residents homes and communities should be respected and treated with a priority over this quarry.

The development has been assessed having regard to impacts on residents within the communities and the proposal is deemed acceptable.

Bryn Group carry out works and then apply for retrospective planning, operates outside permitted hours.

The application before members is to extend the quarry and consolidate existing quarry activities which can be lawfully carried out under extant planning permissions. The application should be considered on its merits.

Allege that Bryn group threatened staff with their jobs if they don't support the application and get friends and family members to do the same.

No evidence has been provided that any representations received have been made under duress.

Urge councillors to reject application.

This would be a matter for councillors to consider having regard to the relevant material planning considerations in respect of the application.

Blocking a public rights of way with the bund.

The Public Rights of Way Officer has been consulted on the application and has offered no objection to the application. Obstruction of Public Rights of Way is subject to specific legislation and therefore should this occur action can be undertaken.

This place needs to be closed down not extended.

Just for the financial benefit of applicants.

These are the personal views of the objectors.

No safe or secure fence to keep people out of quarry.

This would be a matter for the quarry operator to address through their responsibilities as landowner and in respect of other legislation (such as health and safety legislation).

CCBC ignores residents.

The representations received from residents have been summarised in this report. Impact on Ecology, habitats and biodiversity, landscape and heritage would be much greater than acknowledged in the Environmental Statement.

The Environmental Statement and subsequent submissions by the applicant are considered to be sufficient to address the issues raised above.

Contrary to the Council's duty under the Wellbeing of Future Generations (Wales) Act 2015.

The duties under the Well-Being of Future Generations (Wales) Act 2015 have been considered as detailed within the other material considerations section of this report.

The Pre-Application Consultation and conclusions was flawed.

It is considered that the pre-application consultation accorded with statutory requirements for validation of the planning application.

The area around the application site has a low environmental capacity to absorb a further 24 years of quarrying.

The argument put forward about the scarcity and quality of the High Specification Aggregate is not compelling enough.

The application has been considered with regard to National Planning Policy including Planning Policy Wales, Minerals Technical Advice Note 1 and supporting Regional Technical Statement. The consideration of environmental capacity has been balanced against the extension of an existing quarry operation which has the ability to produce High Specification Aggregate and the proposal is considered acceptable and in accordance with paragraph 49 of MTAN1 where supply of an aggregate of a particular specification is clearly demonstrated.

Extension of this quarry is not justified in the sensitive location.

The application has been considered in respect of the designations and impacts of the development is subject to the planning conditions proposed is considered to have an acceptable impact.

Impact on Coal workings, Historic mining records are not complete and there is a risk of subsidence/sink holes.

The Coal Authority have been consulted on the application and have raised no objections in relation to the development.

The Transport Assessment has not taken into consideration the Ty Du Farm development in Nelson.

The proposed traffic from this application would remain the same as the existing quarry operation with vehicle movements restricted by planning conditions and therefore would have neutral impact in overall traffic numbers versus the current baseline. The Transportation Engineering Manager has raised no objections to the development.

<u>Other material considerations:</u> The duty to improve the economic, social, environmental and cultural well-being of Wales, has been considered in accordance with the sustainable development principle, under section 3 of the Well-Being of Future Generations (Wales) Act 2015. In reaching the recommendation below, the ways of working set out at section 5 of that Act have been taken into account, and it is considered that the recommendation is consistent with the sustainable development principle as required by section 8 of that Act.

Future Wales - The National Plan 2040 was published on 24 February 2021 and forms part of the statutory development plan for the county borough. In addition to this Planning Policy Wales (PPW) has been amended to take account of Future Wales and PPW Edition 11 has also been published on 24th February 2021. In reaching the conclusion below full account has been taken of both Future Wales and PPW Edition 11 and where they are particularly pertinent to the consideration of the proposals they have been considered as part of the officer's report. It is considered that the recommendation(s) in respect of the proposals is (are) in conformity with both Future Wales and PPW Edition 11.

RECOMMENDATION (A) that the application is DEFERRED to allow the applicants to enter into a Section 106 Agreement as set out above (B) On completion of the Agreement, that planning permission is GRANTED.

This permission is subject to the following condition(s)

01) The development hereby permitted shall be begun before the expiration of five years from the date of this permission. REASON: To comply with the provisions of Section 91 of the Town and Country Planning Act 1990. 02) The development shall be carried out in accordance with the following approved plans and documents: Drawing Reference BAL-NQE-2017-50m -026 - Site location plan 1 5000 Drawing Reference BAL-NQE-2017-50m-018rev A - Site location plan-A4 Drawing Reference BAL-NQE-2017-50m-017revD - Distances Drawing Reference BAL-NQE-2017-50m-023 - Section location plan Drawing Reference BAL-2018-NQE-50m-022 - Sections Drawing Reference BAL-NQE-2017-50m-020 - Extraction phasing Drawing Reference BAL-NQE-2017-50m-019 - Restoration phasing Drawing Reference BAL-NQE-2017-50m -003revD - Fully extracted guarry with 50m standoff Drawing Reference BAL-NQE-2017-50m -002revD - Whole site restoration with 50m standoff Drawing Reference BAL-NQE-2017-50m-001revB - New quarry extension areas with 50m standoff Drawing Reference BAL-NQE-2017-50m-004revB - Extraction Phase 1 Drawing Reference BAL-NQE-2017-50m-005revB - Extraction Phase 2 Drawing Reference BAL-NQE-2017-50m-006revB - Extraction Phase 3 Drawing Reference BAL-NQE-2017-50m 007revB - Extraction Phase 4 Drawing Reference BAL-NQE-2017-50m -008revB - Extraction Phase 5 Drawing Reference BAL-NQE-2017-50m-009revB - Extraction Phase 6 Drawing Reference BAL-NQE-2017-50m-010revB - Restoration Phase A Drawing Reference BAL-NQE-2017-50m-011revB - Restoration Phase B Drawing Reference AL-NQE-2017050m-012A - Restoration Phase C Drawing Reference BAL-NQE-2017-50m-013A - Restoration Phase D Drawing Reference BAL-NQE-2017-50m-014A - Restoration Phase E Drawing Reference BAL-NQE-2017-50m-015revA - Restoration Phase F Drawing Reference BAL-NQE-2017-50m-016revB - Restoration Phase G Drawing Reference BAL-NQE-2017-50m-002revE - Whole Site Restoration REASON: To ensure that the development is carried out only as approved by the Local Planning Authority.

- 03) Notwithstanding the submitted details no development relating to the quarry extension shall take place until an updated drainage scheme is submitted to and approved in writing by the Local Planning Authority. The drainage scheme shall include an updated Water Management system, Water Quality and Quantity Monitoring and Contingency Plan as well as details of the implementation, maintenance and management of the sustainable drainage scheme. The approved scheme shall be implemented and thereafter managed and maintained in accordance with the approved details. REASON: To ensure protection of water quality in accordance with policy CW5 of the adopted Caerphilly County Borough Local Development Plan up to 2021.
- 04) Before phase A of the restoration commences a full restoration scheme shall be submitted and approved in writing by the Local Planning Authority.

The scheme shall include but not be limited to the following: Details of the design, implementation, maintenance and management of the sustainable drainage scheme for each phase of the restoration and the final restoration proposals. The scheme shall be implemented and thereafter managed and maintained in accordance with the approved details. Those details shall include:

- i) a timetable for the implementation for each phase of the restoration
- ii) detailed drawings
- iii) detailed drainage calculations

iv) a management and maintenance plan for the lifetime of the development. REASON: To ensure suitable drainage and protection of water quality in accordance with policy CW5 of the adopted Caerphilly County Borough Local Development Plan up to 2021.

05) Within 6 months of the approval of the application, a management and monitoring plan for the peat/wetland areas and Waun Rhyd SINC shall be submitted to and approved in writing by the Local Planning Authority. The management plan shall include details of post development monitoring and reporting, and a vegetation monitoring programme to include baseline and ongoing Phase 2 vegetation surveys of the SINC. The management and monitoring plan shall be implemented as agreed.

REASON: To provide biodiversity conservation measures, in accordance with Part 1 Section 6 of the Environment (Wales) Act 2016, and policy contained in Welsh Assembly Government's Planning Policy Wales (2016) and Tan 5 Nature Conservation and Planning (2009) and policy CW4 of the adopted Caerphilly County Borough Local Development Plan up to 2021.

06) Prior to the commencement of development, a hydrological and ground water monitoring strategy for the application site and the adjacent SINC shall be submitted to and approved in writing by the Local Planning Authority. The strategy shall be implemented as approved.
 REASON: To provide biodiversity conservation measures, in accordance with Part 1 Section 6 of the Environment (Wales) Act 2016, and policy contained in

Part 1 Section 6 of the Environment (Wales) Act 2016, and policy contained in Welsh Assembly Government's Planning Policy Wales (2016) and Tan 5 Nature Conservation and Planning (2009) and policy CW4 of the adopted Caerphilly County Borough Local Development Plan up to 2021.

07) Prior to the commencement of development, a reptile strategy shall be submitted to and approved in writing by the Local Planning Authority. The strategy shall be implemented as approved. REASON: To provide biodiversity conservation measures, in accordance with

REASON: To provide biodiversity conservation measures, in accordance with Part 1 Section 6 of the Environment (Wales) Act 2016, and policy contained in Welsh Assembly Government's Planning Policy Wales (2016) and Tan 5 Nature Conservation and Planning (2009) and policy CW4 of the adopted Caerphilly County Borough Local Development Plan up to 2021. 08) The maximum volume of stone exported from the site shall not exceed 400 tonnes a day. Records of the volume of stone exported from the site shall be kept by the quarry operator and shall be made available to the Local Planning Authority on request. REASON: In the interests of highway safety and general amenity in accordance

REASON: In the interests of highway safety and general amenity in accordance with policies CW2 and CW3 of the adopted Caerphilly County Borough Local Development Plan up to 2021.

09) The maximum volume of waste material for fill imported to the site shall not exceed 200 tonnes a day. Records of the volume of fill imported to the site shall be kept by the quarry operator and shall be made available to the Local Planning Authority on request. REASON: In the interests of highway safety and general amenity in accordance

with policies CW2 and CW3 of the adopted Caerphilly County Borough Local Development Plan up to 2021.

- 10) No vehicle shall enter the public highway unless its wheels and chassis have been cleaned to prevent material being deposited on the highway. REASON: In the interests of highway safety and to prevent mud being deposited on the highway in accordance with policy CW3 of the adopted Caerphilly County Borough Local Development Plan up to 2021.
- A maximum of three vehicles laden with mineral extracted under this permission shall leave the site and enter the B4254 during each of the following time periods during school term time:- 08.10 09.10 hours, 11.55 12.55 hours and 15.15 16.00 hours.
 REASON: In the interests of highway safety and general amenity in accordance with policies CW2 and CW3 of the adopted Caerphilly County Borough Local

Development Plan up to 2021.

- 12) Notwithstanding the submitted plans within 3 months of the date of this consent, detailed proposed topographic plans and accompanying sections showing the proposed ground profile of the mounds at suitable intervals along the mounds showing the proposed gentler gradients. The development shall be carried out in accordance with the approved details. REASON: In the interests of visual amenity in accordance with policy SP6 of the adopted Caerphilly County Borough Local Development Plan up to 2021.
- 13) A suitably scaled and detailed planting plan and written specification (following the submitted drawing Landscape and Ecology Strategy dated June 2020 Drawing number 481 'PLANNING'01 Issue 01) shall be submitted for the written approval of the Local Planning Authority within three months of the date of this consent. The submitted details shall include the proposed soil types and depth, ground preparation, native planting species and mixes, plant sizes, planting numbers, wildflower and species grass seed mixes and sowing rates. Details of tree guards, mulches and the location of any stock-proof fencing, along with

details, in order to protect proposed woodland, hedgerows, wildflower and all areas of relocated peat. The development shall be carried out in accordance with the approved details.

REASON: In the interests of visual amenity in accordance with policy SP6 of the adopted Caerphilly County Borough Local Development Plan up to 2021.

- 14) A construction works detailed timetable/programme, highlighting phasing of all operations during the construction period of the perimeter mounds, including implementation a timetable for construction, placing of soils and all seeding and planting operations shall be submitted for the written approval of the Local Planning Authority within three months of the date of this consent. The development shall be carried out in accordance with the approved details. REASON: In the interests of visual amenity in accordance with policy SP6 of the adopted Caerphilly County Borough Local Development Plan up to 2021.
- 15) Details relating to the 5 year landscape maintenance and defects plan and schedule of maintenance operations including routine physical tasks with monthly timetable, to satisfy appropriate standards of aftercare and to enable the soft landscape design, mitigation and implementation objectives to be satisfied. Including details of who is responsible for these tasks shall be submitted within three months of the date of this consent. The development shall be carried out in accordance with the approved details.

REASON: In the interests of visual amenity in accordance with policy SP6 of the adopted Caerphilly County Borough Local Development Plan up to 2021.

- 16) A written detailed medium and long term landscape management plan, covering a 15 year period plus, including areas of peat translocation and to ensure that the proposed landscaping successfully matures and integrates the proposed quarry extension shall be submitted for the written approval of the Local Planning Authority within three months of the date of this consent. The development shall be carried out in accordance with the approved details. REASON: In the interests of visual amenity in accordance with policy SP6 of the adopted Caerphilly County Borough Local Development Plan up to 2021.
- 17) The operation phase for the proposed quarry extension shall only commence once the perimeter mounds have been completed and seeded and planted, with a completion report submitted, along with photographs both on site and from local residential areas and adjacent PRoW Viewpoints 08, 09,and 11 for the written approval of the Local Planning Authority. REASON: In the interests of visual amenity in accordance with policy SP6 of the adopted Caerphilly County Borough Local Development Plan up to 2021.
- 18) An Arboricultural survey in accordance with recommendations given in BS 5837:2012 'Trees in relation to construction' and the draft Supplementary Planning Guidance LDP4 'Trees and Development' Tree Constraints Plan (TCP),Root Protection Area (RPA), Tree Protection Plan (TPP) shall be

submitted for the written approval of the Local Planning Authority within three months of the date of this consent. The development shall be carried out in accordance with the approved details.

REASON: In the interests of visual amenity in accordance with policy SP6 of the adopted Caerphilly County Borough Local Development Plan up to 2021.

19) Except in emergencies to maintain safe quarry working (which shall be notified to the Local Planning Authority as soon as practicable) or unless the Local Planning Authority has agreed otherwise in writing:

i) The winning, working and processing of stone and the tipping of inert waste shall not be carried out except between the following times

0800 - 1800 hours Monday to Friday

0800-1300 hours Saturday

ii) No blasting or hammering shall be carried out except between the hours of 1000 - 1600 hours Monday - Friday

iii) No operations other than environmental monitoring and water pumping shall take place at the site on Sundays or bank/public holidays.

REASON: To protect the amenities of local residents in accordance with policies CW2 of the adopted Caerphilly County Borough Local Development Plan up to 2021.

20) Blasting shall be designed so that the ground vibration measured as peak particle velocity in any one of three orthogonal planes shall not exceed 4 millimetres per second in 95% of all blasts measured over any 6 month period and no individual blast shall exceed a PPV of 8mm/second as measured at any sensitive receptor.
PEASON: To safeguard the amonity interests of local residents in accordance

REASON: To safeguard the amenity interests of local residents in accordance with policies CW2 and CW3 of the adopted Caerphilly County Borough Local Development Plan up to 2021.

- No loaded lorries shall leave the site unless sheeted with the exception of those carrying stone larger than 500mm.
 REASON: To prevent material being deposited on the highway in the interests of highway safety and to safeguard the local environment in accordance with policies CW2 and CW3 of the adopted Caerphilly County Borough Local Development Plan up to 2021.
- 22) No secondary blasting shall be carried out at the site except with the prior written agreement of the Local Planning Authority. REASON: To safeguard the amenity interests of local residents in accordance with policies CW2 of the adopted Caerphilly County Borough Local Development Plan up to 2021.
- 23) No Further blasting shall take place until a fully detailed scheme for the methods to be employed to minimise the effects of the air blast overpressure arising from blasting, having regard to blast design, methods of initiation, and the prevailing

weather conditions has been submitted to the Local Planning Authority for approval. Once approved the scheme shall be implemented in its entirety and the results made available to the Local Planning Authority upon request. REASON: To protect the amenities of the local environment and to ensure compliance with the conditions relating to the blasting in accordance with policies CW2 of the adopted Caerphilly County Borough Local Development Plan up to 2021.

24) No further quarrying operations, including the breaking up, movement or export of stone or other material shall take place until a scheme and programme of measures for the suppression of dust has been submitted to and approved by the local planning authority. The scheme shall include:

A) the suppression of dust caused by the moving and storage of soil and overburden, stone and other materials within the site

B) dust suppression on haul roads

C) dust arising from blasting

The scheme shall be implemented and complied with at all times, once approved.

REASON: In the interests of amenity in accordance with policy CW2 of the adopted Caerphilly County Borough Local Development Plan up to 2021.

- 25) The daytime environmental noise limits (0800 1800hrs) shall not exceed the proposed environmental noise limits stated at the locations contained in 4153/NIA1_Rev2 Environmental Noise Impact Assessment dated 2nd July 2020. REASON: In the interests of amenity in accordance with policy CW2 of the adopted Caerphilly County Borough Local Development Plan up to 2021.
- Green Acres bungalow must remain within the ownership and control of Bryn Group until such time as the quarry has been extended and fully restored in line with this permission.
 REASON: In the interests of amenity in accordance with policy CW2 of the

adopted Caerphilly County Borough Local Development Plan up to 2021.

27) Within three months of the date of this consent a scheme for off-site dust monitoring shall be submitted to and agreed in writing with the Local Planning Authority. The agreed scheme of off-site dust monitoring shall be implemented prior to any development being carried out in respect of the quarry extension. The approved scheme must thereafter be adhered until the completion of final restoration works.

REASON: In the interest of the amenity of local residents in accordance with policy CW2 of the adopted Caerphilly County Borough Local Development Plan up to 2021.

28) Within three months of the date of this consent a scheme for off-site PM10 monitoring shall be submitted to and agreed in writing with the Local Planning Authority. The agreed scheme of PM10 monitoring shall be implemented prior to

any development being carried out in respect of the quarry extension. The approved scheme must thereafter be adhered until the completion of final restoration works.

REASON: In the interest of the amenity of local residents in accordance with policy CW2 of the adopted Caerphilly County Borough Local Development Plan up to 2021.

29) Before any soils or hardcore that do not fall within the green category set out in Table 2 of the WLGA document 'Requirements for the Chemical Testing of Imported Materials for Various End Uses and Validation of Cover Systems 2013' are brought on to site, a scheme for their importation and testing for contamination shall be submitted to and agreed in writing with the Local Planning Authority. The development shall thereafter be carried out in accordance with the approved scheme.

REASON: In the interests of public health and in accordance with Policy CW2 of the Caerphilly County Borough Local Development Plan up to 2021.

30) Details of a safety bund/water screen around the quarry boundary and details of the installation of interceptors for potential contaminants shall be submitted for the written approval of the Local Planning Authority within three months of the date of this consent. The development shall be carried out in accordance with the approved details.

REASON: in the interests of the prevention of contamination of the water environment in accordance with policy CW6 of the adopted Caerphilly County Borough Local Development Plan up to 2021.

Extraction of minerals shall cease by 31 December 2046 and restoration shall be completed by 31 December 2053.
 REASON: The permission relates to temporary development and to ensure that the site is restored in a timely manner.

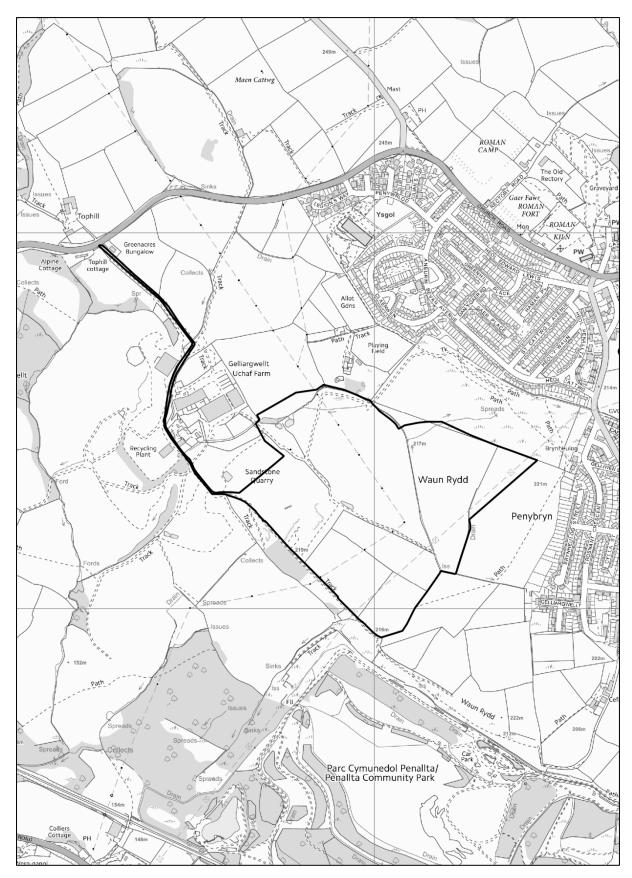
Advisory Note(s)

Please find attached the comments of The Land Drainage Officer, Fire Authority, Rights of Way Officer that are brought to the applicant's attention.

Any intrusive activities which disturb or enter any coal seams, coal mine workings or coal mine entries (shafts and adits) requires a Coal Authority Permit. Such activities could include site investigation boreholes, digging of foundations, piling activities, other ground works and any subsequent treatment of coal mine workings and coal mine entries for ground stability purposes. Failure to obtain a Coal Authority Permit for such activities is trespass, with the potential for court action.

If any coal mining feature is unexpectedly encountered during development, this should be reported immediately to the Coal Authority on 0345 762 6848. Further information is available on the Coal Authority website at: www.gov.uk/coalauthority.

20-0702-FULL



This page is intentionally left blank

Application Number: 21/0585/RM

Date Received: 10.06.2021

Applicant: Pobl/Lovell

Description and Location of Development: Seek approval of the reserved matters in respect of access, appearance, landscaping, layout and scale of planning consent 20/0047/OUT (Redevelop the site for residential development (up to 125 units) and all associated works (all matters reserved)) and discharge conditions 01, 02, 06, 07, 10, 11, 14, 17 and 18 - Land At Former Pontllanfraith House Blackwood Road Pontllanfraith

APPLICATION TYPE: Approval of Reserved Matters

SITE AND DEVELOPMENT

<u>Location:</u> The application site is located to the east of Blackwood Road in Pontllanfraith on the site of the former Council Offices (Ty Pontllanfraith).

<u>Site description:</u> The application site comprises of the former council building (now demolished) in the central part of the site, together with the car parking areas to the north and south and areas of open space to the east and west. Most of the site is unallocated in the adopted LDP with the exception of the eastern part of the site which forms part of the Sir Harold Finch Memorial Park. The Memorial Park itself extends to the north and west of the application site and a medical centre is located to the south. A Grade II Listed War Memorial is also located within the site to the west of the former council offices building. This Memorial will be retained as part of the proposed development.

To the north of the site is a designated Local Nature Reserve, and to the north-west of the site is a Site of Special Scientific Interest (SSSI). The site is also bounded extensively by trees protected by a Tree Preservation Order (TPO) and a public right of way runs along the southern boundary.

<u>Development:</u> Approval of reserved matters is sought for access, layout, landscaping, appearance and scale for up to 125 dwellings pursuant to outline planning permission 20/0047/OUT, which was granted on 19th April 2021. The application also seeks to discharge conditions 01 (Reserved Matters), 02 (Reserved Matters), 06 (Arboricultural Method Statement), 07 (Contamination Scheme), 10 (Dust Mitigation Scheme), 11 (Noise Mitigation Scheme), 14 (Clearance/Felling Statement), 17 (Travel Plan) and 18 (Public Footpath Details) attached to the outline planning permission.

The proposed development would provide 123 residential units that comprise of a mixture of 2, 3 and 4 bed houses and 1 and 2 bed flats. The majority of residential units would be 2 storey in height with 1 bungalow also proposed. The residential units would

broadly be split equally between social rent, low cost home ownership and general market housing. The affordable units would be managed by POBL Housing Association.

The application is supported by the following: Travel Plan Tree Retention/Removal Plan Tree Protection Plan Arboricultural Method Statement Planting Plan and Play Area Layout Planting Management Plan Preliminary Ecological Appraisal Report Reptile Survey Great Crested Newt Report **Ecological Technical Note** National Vegetation Classification Survey Report Geotechnical and Geo-Environmental Reports **Remediation Strategy Report Construction Environmental Management Plan Ecological Construction Method Statement** Environmental Plan

<u>Materials</u>: The proposed residential units would predominantly be finished in a combination of red face brick and a white roughcast render. Red detail brick would also be used for contrast band courses and window heads. The roof finishes would primarily comprise of smooth grey tiles with terracotta ridge tiles and scroll finials to match front gables.

The proposed boundary treatments would comprise of a mixture of 1.8m high close board fence and brick screen wall to enclose the private amenity space of residential dwellings. Elsewhere on the site, a combination of lower level vertical railings, stone walls and timber post and railings are proposed.

<u>Ancillary development, e.g. parking:</u> The proposed residential development would include two areas of public open space incorporating natural play facilities. The larger of the two open space areas would be located centrally within the site with the other located on the eastern edge. Both areas of open space would also form part of the sustainable drainage system (SuDS) for the site. A small area of amenity green space is also proposed just to the northwest of the central area of public open space and a formalised soft landscape setting is proposed for the listed war memorial.

The site's existing network of footpath links to Blackwood Road to the west of the site and Sir Harold Finch Memorial Park to the north and east would be retained as part of the proposed development. The existing public right of way which runs along the southern boundary of the site would also be retained. In terms of highways and car parking provision, the proposed residential development would be served by the existing vehicular access off the roundabout at Blackwood Road. A mixture of private parking courts and off-street parking to the side and rear of the proposed houses would also serve individual households.

PLANNING HISTORY 2010 TO PRESENT 12/0661/LA - Convert flat roof to pitched - Granted 01.11.12.

20/0047/OUT - Redevelop the site for residential development (up to 125 units) and all associated works (all matters reserved) - Granted 19.04.21.

POLICY

LOCAL DEVELOPMENT PLAN The Caerphilly County Borough Local Development Plan up to 2021 - Adopted November 2010.

<u>Site Allocation:</u> The site is within the settlement boundary and the eastern part of the site is allocated as a leisure use (Policy LE1.9 - Harold Finch Memorial Park). A cycle route (Policy TR1.9) - Network Links from Blackwood /Pontllanfraith Cycle Link) also runs along the southern boundary of the site.

Policies: Strategic Policies

Policy SP2 (Development Strategy (NCC)), Policy SP4 (Settlement Strategy), Policy SP5 (Settlement Boundaries), Policy SP6 (Place Making), Policy SP7 (Planning Obligations), SP10 (Conservation of Natural Heritage), Policy SP14 (Total Housing Requirements) and Policy SP15 (Affordable Housing Target).

Countywide Policies

Policy CW1 (Sustainable Transport, Accessibility and Social Inclusion), Policy CW2 (Amenity), Policy CW3 (Design Considerations: Highways), Policy CW4 (Natural Heritage Protection), Policy CW5 (Protection of the Water Environment), Policy CW6 (Trees Woodland and Hedgerow Protection), Policy CW10 (Leisure and Open Space Provision), Policy CW11 (Affordable Housing Planning Obligations) and Policy CW15 (General Locational Constraints).

Supplementary Planning Guidance

LDP1: Affordable Housing Obligations, LDP4: Trees and Development, LDP 5: Car Parking Standards and LDP 6: Building Better Places to Live.

Future Wales

Policy 2 - Shaping Urban Growth ad Regeneration - Strategic Placemaking, Policy 7 - Delivering Affordable Homes, Policy 9 - Resilient Ecological Networks and Green

Infrastructure, Policy 11 - National Connectivity, Policy 12 - Regional Connectivity and Policy 13 - Supporting Digital Communications.

<u>NATIONAL POLICY</u> Planning Policy Wales (Edition 11, February 2021), Technical Advice Note (TAN) 2: Affordable Housing, TAN 5: Nature Conservation and Planning, TAN 12: Design and TAN 24: Historic Environment.

ENVIRONMENTAL IMPACT ASSESSMENT

Did the application have to be screened for an EIA? Yes.

<u>Was an EIA required?</u> No, the details submitted as part of this reserved matters and discharge of condition application remain within the scope of the outline planning permission approved.

COAL MINING LEGACY

<u>Is the site within an area where there are mining legacy issues?</u> The site is located within a high risk coal mining area; however, the findings of intrusive ground investigation works, which were considered at outline planning stage, confirmed that the proposed residential development on the site is at a very low risk from mining related ground instability.

CONSULTATION

Senior Arboricultural Officer (Trees) - The submitted details are considered acceptable.

Natural Resources Wales - Concerns raised regarding the information submitted to date, it is still not clear if the development will allow suitable access to the SSSI for grazing and machinery necessary for its management to ensure that the special features of the SSSI will not decline.

It is noted that a Construction Environmental Management Plan (CEMP) has been submitted in respect of noise and dust but does not extend to robust measures to prevent contaminants reaching the watercourses which borders the site and leads to the Sirhowy River. It is therefore recommended that the CEMP is revised accordingly to include appropriate measures.

Also, concerns are raised regarding planting and seeding and provides advice to retain existing grasslands and to avoid using bought seed mixes and instead harvest seeds/ green hay from Memorial Park Meadows SSSI or existing grassland on the development site rather than bringing in seed mixes which often have non-local species in them.

Landscape Architect - CCBC - Has notable concerns and recommends that the layout is amended with existing TPO trees protected. Whilst it is appreciated that tree planting is

proposed to mitigate for this reduction in mature trees planted, it is worth highlighting that these existing mature trees add significant quality to the site both in terms of visual amenity and biodiversity value and that their loss requires offsetting by mitigation tree planting, which will take decades before mitigation is fully achieved.

Ecologist - In respect of the proposed development for consideration no objection is raised subject to the imposition of conditions imposed to any consent to secure biodiversity conservation and enhancement.

Parks And Open Spaces - No comments received.

Transportation Engineering Manager - CCBC - Highways have no objection to this planning application subject to conditions.

In respect of the details seeking agreement in respect of Condition 17 of planning consent 20/0047/OUT, the Travel Plan submitted is considered acceptable.

Heritage And Placemaking Officer - Comments in respect of the revised plans submitted have yet to be received, however those comments will be reported to members verbally.

CCBC Housing Enabling Officer - The area for development is situated in the Pontllanfraith ward, which for the purposes of the Affordable Housing SPG attracts an affordable housing target of up to 25%, subject to viability. Affordable housing will be made up of social rented and shared ownership units. The development proposes an affordable housing provision far greater than the policy requirement.

Head Of Public Protection - CCBC - In respect of conditions 07, 10, 11 the details submitted are considered acceptable.

Rights Of Way Officer - Following discussions with the applicant / developer, we have secured a contribution towards the improvement of the adjacent public footpath (FP88 Mynyddislwyn). We therefore have no further comments to make regarding this application.

CADW - No comments received at the time of writing the report.

Senior Engineer (Land Drainage) - The developer has submitted a separate application for Sustainable Drainage Approval in accordance with Schedule 3 of the Flood and Water Management Act 2010 and the Sustainable Drainage Approval Body has granted consent.

Principal Valuer - No adverse comments offered.

CCBC - 21st Century Schools - With respect to the above application, there is room in all the schools below should the development proceed:-Libanus Primary Blackwood Comp YG Trelyn YG Cwm Rhymni

The Coal Authority - On the basis that there are no recorded coal mining features at surface which could affect the spatial layout of development and none of the conditions referenced in the application relate to coal mining legacy matters, the Coal Authority wishes to raise no comments regarding this reserved matters/condition discharge submission.

Dwr Cymru - No objection but provides informal advice to the developer.

Police Architectural Liaison Officer - No comments received at the time of writing the report.

Western Power Distribution - Provides advice to be conveyed to the developers.

Strategic & Development Plans - No adverse comments offered.

ADVERTISEMENT

Extent of advertisement: The application was advertised in the press, by means of a site notice and twenty six neighbours were notified by way of letter.

Response: None.

Summary of observations: Not applicable.

SECTION 17 CRIME AND DISORDER ACT

What is the likely effect of the determination of this application on the need for the Local Planning Authority to do all it reasonably can to prevent crime and disorder in its area? There are no specific crime and disorder implications material to the determination of this application.

EU HABITATS DIRECTIVE

<u>Does the development affect any protected wildlife species?</u> No, the application is supported by ecology surveys and it is not considered that the proposed development would have an impact on protected species.

COMMUNITY INFRASTRUCTURE LEVY (CIL)

<u>Is this development Community Infrastructure Levy liable?</u> Yes the development is CIL liable and falls within the mid-viability charging zone for which CIL is charged at a rate of £25 per square metre plus indexation for new development.

ANALYSIS

<u>Policies:</u> The application site is located within settlement limits and outline planning permission was granted for up to 125 residential units on 19th April 2021. The principle of residential development on the site has therefore been established and the following detailed matters are considered in turn: layout, design and placemaking; heritage assets; access and parking provision; trees and landscaping; residential amenity; ecology; sustainable drainage; affordable housing and other matters controlled by condition of the outline planning permission.

Layout, Design and Placemaking

Policy SP6 focuses on placemaking and broadly requires development proposals to help create sustainable places by having full regard to the local context and any special features which contribute to local distinctiveness. In particular, the policy also requires, among other things, a high standard of design and layout that reflects sustainable transport and accessibility principles. Planning Policy Wales (PPW) also adopts a placemaking approach to decision making on planning applications (paragraph 2.9), highlighting the need to consider the context, function and relationships between a development site and its wider surroundings, and the potential to create high quality development and public spaces.

In terms of layout, the proposed development would integrate with the surrounding built form and provide a good urban presence by fronting short terrace blocks on to Blackwood Road to the west of the site. On the corner plot adjacent to the terrace blocks would be a dual frontage apartment building that would act as a focal point when entering the site off Blackwood Road. Many of the proposed houses would also face out towards Sir Harold Finch Memorial Park to the north and overlook the existing footpath links that would be retained as part of the proposed development. Similarly, a number of proposed houses on the southern edge of the site would front on to the existing public right of way and new pedestrian links would be introduced. Such pedestrian links would provide good levels of access through the site and connectivity with nearby community facilities.

Within the site itself, the proposed houses and apartments would predominantly front on to internal estate roads and the areas of public open space, providing active frontages and natural surveillance of the public realm. Houses proposed on prominent corner plots would also benefit from either dual frontages or dual aspect rooms containing both front and side windows, which again maintains active frontages throughout the site and increases visual interest.

The entrance to the proposed rear private parking courts is either via an underpass with a residential unit above or directly opposite neighbouring residential units which front on to the entrance. This would ensure that the access into the car parking courts benefits from natural surveillance that would reduce opportunities for crime.

The proposed development would have an appropriate density of approximately 30 dwellings per hectare and the wider site layout would have an obvious street hierarchy. The built form would be broken up by the proposed central area of public open space and the retained Grade II Listed War Memorial, which would also provide the main focal points within the development. The central area of open space would be multifunctional, adding visual and amenity benefits whilst also having sustainable drainage and play space functions. The War Memorial would have a more formal setting created by the soft and hard landscaping proposed. The linear tree lined avenue between the War Memorial and the central area of public open space would also provide a visual connection between the two and create a vista towards the War Memorial when viewed or approached from within the site.

With regard to scale and design, the proposed residential buildings would primarily be two storey in height, which is in keeping with the local context. Whilst there would be variety in the design of individual buildings, they would all be within the 'Arts and Craft' style. The proposed building frontages are considered to be acceptable in terms of the combination of dwelling types placed together and it is considered that logical and interesting streetscapes would be created. The proposed materials would broadly comprise of a combination of red face brick and a white roughcast render. Red detail brick would also be used for contrast band courses and window heads, and the roof finishes would primarily comprise of smooth grey tiles with terracotta ridge tiles and scroll finials to match front gables. Such materials are considered to be visually acceptable within the local context.

It is therefore considered that the proposed residential development would meet the requirements of Policy SP6 and the placemaking principles of PPW. However, at the time of writing, a consultation response had not been received from the Heritage and Placemaking Officer. As such, an update of the Officer's response will be provided verbally at the Planning Committee and if necessary, further advice will be given in respect of the final recommendations.

Heritage Assets

As indicated above, the War Memorial is a Grade II Listed Building and as such, the proposed residential development would have an impact on its setting. PPW advises that there is a statutory requirement to have special regard to the desirability of preserving the setting of a listed building (paragraph 6.1.10). Technical Advice Note (TAN) 24 also explains that the setting of a historic asset includes the surroundings in which it is understood, experienced and appreciated embracing present and past relationships to the surrounding landscaping (paragraph 1.25). Moreover, TAN 24 goes on to state that the extent of any setting is not fixed and may change as the historic asset and its surroundings evolve.

The War Memorial is currently sited in a small terraced enclosure in open ground. The proposed Alms-house style cottages would partially enclose and overlook the War Memorial to some degree. However, the proposed soft and hard landscaping details

would to some extent visually separate the semi-private space of the dwellings and the public space in which the War Monument would be sited. The landscaping proposals would also create a more formal setting than the space which surrounds it and as such, it is considered that the proposed residential development would preserve the setting of this Listed Building. Accordingly, the proposed residential development is considered to meet the requirements of PPW and TAN 24 in respect of this matter.

Access and Parking Provision

Policy CW1 states that, amongst other things, development proposals that are likely to generate a significant number of trips will only be permitted provided that walking and cycling are actively encouraged and a travel plan is provided, where appropriate. The requirement for a Travel Plan was secured under condition 17 of the outline planning permission and has been submitted with the current application. The Travel Plan confirms that the application site is located within a sustainable location with good access to a range of local services and facilities via existing footpaths and cycleways as well as nearby public transport provision. The Travel Plan also contains a number of measures that are intended to reduce the number of single occupancy car trips and promote greater use of sustainable modes of transport such as walking, cycling and the use of public transport. A confirmation letter has also been provided alongside the Travel Plan, which commits to the appointment of a Travel Plan Co-ordinator who will be responsible for reviewing, updating and implementing the measures within the Travel Plan, which include cycle parking for residents and visitors. The Council's Transportation Engineering Manager has reviewed the submitted details and confirmed that they are acceptable. As such, the proposal is considered to be in accordance with Policy CW1 of the adopted LDP.

Policy CW3, which relates more specifically to highway design considerations, states that development proposals must have regard for the safe, effective and efficient use of the transportation network; ensure that new access roads are designed to promote sustainable modes of transport and are capable of accommodating the traffic generated by the proposal; be in accordance with the CSS Wales Parking Standards; and have due regard to the restrictions relevant to the road hierarchy.

The existing vehicular access in to the site from the Blackwood Road roundabout would be retained without alteration and the proposed residential units would be accessed either directly off new internal access roads or via shared private driveways. The proposed residential development as a whole would be designed to be a 20 mph environment, encouraging walking and cycling with numerous links to the surrounding footpath/cycleway network. A mixture of private parking courts and off-street parking to the front, side and rear of the proposed residential units would also serve individual households.

The impact of the proposed residential development on the surrounding highway network was considered at outline application stage where the number of traffic trips generated was found to be acceptable. Whilst access was reserved for future consideration, an assessment of the existing vehicular access to the site from Blackwood Road roundabout was also undertaken at outline stage and was deemed to be capable of adequately accommodating the proposed development. In respect of the internal estate road and parking details submitted at reserve matters stage, the Council's Transportation Engineering Services Manager has indicated that the proposed residential development is acceptable in terms of visibility splays at junctions, turning heads for accommodating refuse vehicles and road and footway widths. It has also been confirmed that the proposed level of parking for each of the proposed residential units and visitors is in accordance with the requirements of the adopted LDP 5: Car Parking Standards SPG. On this basis, no objection has been raised in respect of the proposal, subject to the imposition of a number of conditions relating to details of roads, street lighting and surface water drainage, and the provision and retention of garages and off-street car parking.

Given the above, it is considered that the proposed residential development is acceptable in terms of highway safety, sustainable transport and parking provision. As such, the proposal is considered to be in accordance with Policy CW3 of the adopted LDP.

Trees and Landscaping

Policy CW6 seeks to protect trees, woodland and hedgerows where they make a positive contribution to the natural and built environment. More specifically, the policy requires reasonable efforts to retain trees, woodlands and hedgerows as part of development proposals; arboricultural surveys to provide adequate mitigation and compensation for any that are removed; and adequate protection measures for root systems of any that are retained. The application site has a large number of trees located along the site boundary which are not within the application site but nonetheless are important to the setting of the proposed residential development. Within the site itself there are clusters of trees to the north, and individual trees located centrally and within the western part of the site near the War Memorial. The majority of the trees in and around the site are covered by a Tree Preservation Order (TPO) No. 119/81/GCC.

The outline planning application was supported by a Tree Survey and Arboricultural Impact Assessment (AIA), and the merits of retaining or removing a large number of trees as part of the proposed residential development was considered in detail at this time. Whilst the majority of trees located along the site boundaries would be retained, a number of trees would be removed from within the site, including a small number of trees considered to be of good quality. At the time, it was considered that the retention of these trees would hinder the provision of a good quality, cohesive development layout and, on balance, were not considered to be of such high quality or positive visual amenity value to warrant their retention. Moreover, it was considered that adequate replacement tree planting could be secured as part of an appropriate landscaping scheme. Three TPO trees (T4, T5 and T91) were, however, considered to have significant value in the overall landscape, and accordingly, a condition was imposed to the outline planning permission (Condition 5) securing the retention of these trees.

The proposed layout for the residential development has responded to the requirement to retain the aforementioned trees, with trees T4 and T5 now being located within an additional area of amenity greenspace, which was previously shown as residential units on the indicative layout plan submitted at outline stage. The proposed layout also now shows Tree T91 to be retained within the south-western part of the site. Whilst it is noted that the Council's Landscape Architect is requesting that the proposed layout is further revised to retain more TPO trees, it is considered that the loss of such trees was accepted in principle at outline stage, and the proposed layout has been appropriately revised to remain within the scope of the outline planning permission. In addition, it is considered that a significant amount of compensatory tree planning is also proposed as part of the submitted landscaping/planting scheme that would have visual amenity benefits.

A Tree Retention/Removal Plan, Tree Protection Plan and Arboricultural Method Statement has been submitted which is required by condition 6 of the outline planning permission. The Councils' Arboricultural Officer has reviewed the submitted plans/document and indicated that the details are acceptable.

Overall, it is considered that an appropriate balance has been reached between the benefits of retaining trees of landscape and amenity value and the impact on the layout and viability of the proposed residential development. Moreover, the trees to be retained would be adequately protected during development activity on site and an acceptable level of compensatory tree planting would be provided as part of the proposed landscaping/planting scheme. As such, the proposed residential development is considered to meet the requirements of the Policy CW6 of the adopted LDP.

In respect of landscaping, the submitted Planting Plan and Play Area Layouts illustrate how the existing protected trees would be retained and integrated with the proposed landscaping features, which also form key components of the sustainable drainage scheme that would serve the proposed residential development. These include proposed swales with wildflowers and rain gardens to the fronts of proposed houses, alongside road verges and within public open spaces. Proposed tree, hedge and shrub planting would also be incorporated within street scenes across the site and it is considered that the landscaping and planting proposals would generally utilise green infrastructure to good effect and provide an appropriate visual setting for the proposed residential development.

Notwithstanding the general acceptability of the proposed landscaping and planting proposals, Natural Resources Wales (NRW) has raised some concerns in respect of the proposed use of some non-native species as part of the planting plans and the potential negative impact on the Site of Special Scientific Interest (SSSI) to the north and west of the site. In particular, concerns have been raised in relation to the proposed use of wildflower mixes which often contain inappropriate, non-local species within them. As an alternative, NRW recommends that harvested seeds / green hay from the retained grassland on the development site, or from the Memorial Park meadows, are used as part of the proposed planting plan layouts and management plans and some other non-

native species are removed from the proposals. The Council's Landscape Architect has also raised some concerns in relation to the proposed planting layout and planting management plan, and it is therefore considered that while the general thrust of the landscaping/planting proposals are acceptable, revised details should be secured via condition in order to overcome the landscaping and biodiversity concerns of the consultees.

With regards to proposed hard landscaping and enclosures, it is considered that the proposed residential development would incorporate an appropriate mix of boundary walls, close board fences, stone walls, railings, block paving and tarmac finishes that would appropriately define private, semi-private and public spaces.

Residential Amenity

Policy CW2 states that development proposals should, among other things, not have an unacceptable impact on the amenity of adjacent properties or land, should not result in the overdevelopment of the site or its surroundings and should be compatible with surrounding land uses. It was established at outline planning stage that the proposed residential development would be compatible with neighbouring land uses, which includes a mixture of commercial, community and residential uses. The amount of development proposed at outline stage (up to 125 residential units) was also judged to be acceptable and it is noted that the number of residential units now proposed (123) is slightly less than the maximum number anticipated. As such, the proposed development of the site.

In terms of the impact on surrounding residential properties, the nearest properties are located approximately 40 metres to the northwest and southwest of the site's western boundary. As such, the proposed residential buildings fronting onto Blackwood Road would not give rise to any unacceptable impacts on the amenity of the occupiers of surrounding residential properties by means of overlooking, overshadowing or overbearing.

Whilst a shorter a separation distance of approximately 20 metres would be maintained between the proposed residential buildings and the commercial uses opposite the western boundary of the site at Blackwood Road, this existing use represents a less sensitive use in terms of amenity standards and the separation distance is considered to be acceptable. Similarly, an acceptable separation of at least 30 metres would be maintained between the proposed residential buildings and the community buildings to the south of the site. A band of trees would also help screen these neighbouring uses.

The proposed layout, building orientations and window arrangements would prevent any direct overlooking between the habitable room windows of the proposed residential buildings. It is also considered that the future occupiers of the dwellings would not experience unacceptable levels of overbearing or overshadowing from neighbouring buildings. All of the proposed houses/bungalow would be provided with adequate

private garden space and the future occupiers of the proposed apartments would be able to access and utilise both onsite areas of open space provision and the footpaths which link to Sir Harold Finch Memorial Park to the north.

Overall, it is considered that the proposed residential development is compatible with neighbouring land uses, would not result in overdevelopment of the site and would not have an unacceptable impact on the residential amenity of the occupiers of the surrounding properties or the future occupiers of the development. As such, the proposal is considered to be in accordance with Policy CW2 of the adopted LDP.

Ecology

Policy SP10 seeks to protect, conserve and enhance the natural heritage of the County Borough. Policy CW4 also states that development proposals must conserve, and where appropriate, enhance the ecological importance of local designations, or, where the need for the development outweighs the ecological importance of the site, the harm is minimised by mitigation measures and offset as far as practicable by compensation measures.

As indicated above, the site itself is not covered by any statutory or non-statutory designations. However, to the north of the site is a designated Local Nature Reserve, and to the north and west of the site is a Site of Special Scientific Interest (SSSI). A landscape buffer would be maintained between the curtilages of the proposed residential units and these nature conservation designations and it is not considered that the proposed residential development would have a direct impact on them. It is noted that Natural Resources Wales (NRW) has raised potential concerns in respect of how the SSSI would be accessed for future maintenance. However, it is not considered that the proposed development would necessarily prevent such access as much of the northern boundary of the site would remain undeveloped and two existing footpath links would be retained that provide direct access. A further potential access point also exists to the northwest of the site from the public car park off Blackwood Road.

In respect of the site itself, an additional Reptile Survey (RS) has been submitted with this reserved matters application which indicates that no reptiles were found during the survey undertaken during the summer of 2021. Moreover, the RS confirms that subject to the implementation of appropriate mitigation measures, the proposed residential development is unlikely to have an adverse impact on reptiles during the construction phase of the development and would have a neutral impact during the operational phase. The Council's Ecologist has raised no objection to the proposed development and NRW has confirmed that implementation of the recommendations within the submitted Preliminary Ecological Appraisal Report (PEAR) would overcome any concerns in relation to protected species. It is therefore recommended that the PEAR and all other ecology related reports are included within the approved documents condition and a biodiversity enhancement related condition is imposed as part of any approval.

In terms of onsite habitat, it was highlighted at outline application stage that the grassland in the eastern part of the site had been identified as an important hay meadow type grassland supporting a population of southern marsh orchids. At the time, it was recommended that further consideration be given to the preservation of this habitat either in situ or through translocation. In order to accommodate the number of residential units proposed, it has not been possible to retain much of this habitat in situ and as such, the Council's Ecologist has recommended that a condition be imposed which secures a scheme for the compensation/translocation of this important grassland.

On the basis of the above, subject to imposition of necessary ecology related conditions, it is considered that the proposed residential development would not have an unacceptable impact on local species and habitats. As such, the proposal would meet the requirements of Policies SP10 and CW4 of the adopted LDP.

Surface Water Drainage

In terms of surface water management, the proposed residential development would incorporate a range of Sustainable Drainage Systems (SuDS), comprising of permeable paving, swales, rain gardens and bio-retention areas that would connect to a detention basin which forms part of the area of open space located on the eastern edge of the site. The detention basin would receive the surface water flows from across the site before discharging to an adjacent watercourse. As the proposed development is for more than one dwelling, these details require a separate consent from the SuDS Approval Body which has now been granted. The Council's Drainage Engineer has confirmed that the submitted surface water drainage details are consistent with those approved under the sustainable drainage application.

Affordable Housing

The outline planning permission for the residential development of the site was granted subject to a Section 106 Agreement that required the provision of 25% affordable housing to be provided on site (which equates to 31 dwellings). This accords with Policy CW11 of the LDP. The affordable units will be managed by POBL Housing Association.

<u>Comments from Consultees:</u> Natural Resources Wales together with the Council's Ecologist and Transportation and Engineering Services Manager have requested a Construction Environmental Management Plan (CEMP) by condition, it should be noted that a CEMP has been submitted for approval and the requested details are contained within the document. On that basis it is not considered reasonable or necessary to require any further information in this regard.

Comments from public: No comments received.

<u>Other material considerations:</u> The duty to improve the economic, social, environmental and cultural well-being of Wales, has been considered in accordance with the sustainable development principle, under section 3 of the Well-Being of Future

Generations (Wales) Act 2015. In reaching the recommendation below, the ways of working set out at section 5 of that Act have been taken into account, and it is considered that the recommendation is consistent with the sustainable development principle as required by section 8 of that Act.

Future Wales - The National Plan 2040 was published on 24 February 2021 and forms part of the statutory development plan for the county borough. In addition to this Planning Policy Wales (PPW) has been amended to take account of Future Wales and PPW Edition 11 has also been published on 24th February 2021. In reaching the conclusion below full account has been taken of both Future Wales and PPW Edition 11 and where they are particularly pertinent to the consideration of the proposals they have been considered as part of the officer's report. It is considered that the recommendation(s) in respect of the proposals is (are) in conformity with both Future Wales and PPW Edition 11.

In conclusion the application is recommended for approval subject to conditions.

<u>Living Decision Document:</u> The application also seeks to discharge conditions 01, 02, 06, 07, 10, 11, 14, 15, 17, 18 and 20 attached to outline planning permission 20/0047/OUT. In that regard:-

There is no decision for the Local Planning Authority to make in respect of Condition 01 of planning consent 20/0047/OUT.

There is no decision for the Local Planning Authority to make in respect of Condition 02 of planning consent 20/0047/OUT.

Details in respect of condition 06 of planning consent 20/0047/OUT have been agreed by consent 21/0585/RM dated XX/XX/2021 issued by Caerphilly County Borough Council in respect of Section Through Root Protection and Linear Drain, Tree Protection Plan, Tree Retention/Removal Plan and Arboricultural Method Statement prepared by Treescene Arboricultural Consultants dated 05th October 2021 received on 11.10.2021.

Details in respect of condition 07 of planning consent 20/0047/OUT have been agreed by consent 21/0585/RM dated XX/XX/2021 issued by Caerphilly County Borough Council in respect of the Remediation Strategy Report prepared by Terra Firma received on 26.05.2021, the Geo-Environmental Assessment prepared by Earth Science Partnership and the Geotechnical and Geo-Environmental Report prepared by Terrafirma received on 31.08.2021.

Details in respect of condition 10 of planning consent 20/0047/OUT have been agreed by consent 21/0585/RM dated XX/XX/2021 issued by Caerphilly County Borough Council in respect of the Construction Environmental Management Plan (CEMP) prepared by Lovell received on 31.08.2021. Details in respect of condition 11 of planning consent 20/0047/OUT have been agreed by consent 21/0585/RM dated XX/XX/2021 issued by Caerphilly County Borough Council in respect of the Construction Environmental Management Plan (CEMP) prepared by Lovell received on 31.08.2021.

Details in respect of condition 14 of planning consent 20/0047/OUT have been agreed by consent 21/0585/RM dated XX/XX/2021 issued by Caerphilly County Borough Council in respect of the National Vegetation Classification Survey Report prepared by JBA consulting and the Great Crested Newt Report prepared by JBA consulting both received on 26.05.2021 together with the Ecological Construction Method Statement prepared by Be Ecological Ltd Partnership and the Reptile Survey prepared by Be Ecological Ltd Partnership received on 31.08.2021.

Details in respect of condition 17 of planning consent 20/0047/OUT have been agreed by consent 21/0585/RM dated XX/XX/2021 granted by Caerphilly County Borough Council in respect of the Travel Plan prepared by Acstro and Travel Plan Co-ordinator Letter received on 26.05.2021.

Details in respect of condition 18 of planning consent 20/0047/OUT have been agreed by consent 21/0585/RM dated XX/XX/2021 granted by Caerphilly County Borough Council in accordance with the email received from the Public Rights of Way Officer dated 19.07.2021.

RECOMMENDATION that Permission be GRANTED

This permission is subject to the following condition(s)

- 01) The development hereby permitted shall be begun before the expiration of two years from the date of this permission.
 REASON: To comply with the provisions of Section 91 of the Town and Country Planning Act 1990.
- 02) The development shall be carried out in accordance with the following approved plans and documents:
 Dwg No. TP-01 Rev G Site Layout Plan received on 31.08.2021;
 Dwg No. 01 4P2B X2 LINK Floor Plans received on 19.10.2021;
 Dwg No. 02.1 4P2B X2 LINK Elevations Render Plans received on 19.10.2021;
 Dwg No. 02.2 4P2B X2 LINK Elevations Brick Plans received on 19.10.2021;
 Dwg No. 01 4P2B DQR V1 Floor Plans received on 19.10.2021;
 Dwg No. 02.1 Rev A 4P2B DQR V1 Floor Elevations Render received on 19.10.2021;
 Dwg No. 02.2 Rev A 4P2B DQR V1 Floor Elevations Brick received on 19.10.2021;
 Dwg No. 01 4P2B DQR V2 Floor Plans received on 19.10.2021;
 Dwg No. 01 4P2B DQR V2 Floor Plans received on 19.10.2021;
 Dwg No. 02.1 Rev 1 4P2B DQR V2 Floor Elevations Render received on 19.10.2021;

Dwg No. 02.2 Rev B 4P2B DQR V1 Floor Elevations Brick received on 19.10.2021;

Dwg No. 01 5P3B DQR Gable Floor Plans received on 19.102.2021; Dwg No. 02.1 Rev A 5P3B DQR Gable Elevations Render received on 19.10.2021;

Dwg No. 02.2 Rev B 5P3B DQR Gable Elevations Brick received on 19.10.2021; Dwg No.01 ELSIE V2 Floor Plans received on 19.10.2021;

Dwg No.02.1 Rev A ELSIE V2 Elevations Render received on 19.10.2021;

Dwg No.02.2 Rev B ELSIE V2 Elevations Brick received on 19.10.2021;

Dwg No.01 HUMBERSTONE Floor Plans received on 19.10.2021;

Dwg No.02.1 Rev A HUMBERSTONE Elevations Render received on 19.10.2021;

Dwg No.02.2 Rev B HUMBERSTONE Elevations Brick received on 19.10.2021; Dwg No. 01 Hampstead V3 Floor Plans received on 31.08.2021;

Dwg No.02.1 Rev A HAMPSTEAD Elevations Render received on 26.05.2021;

Dwg No.02.2 Rev A HAMPSTEAD Elevations Brick received on 26.05.2021; Dwg No.01 HOW/LET LINK Floor Plans received on 26.05.2021;

Dwg No.02.1 Rev A HOW/LET LINK Elevations Render received on 26.05.2021; Dwg No.02.2 Rev A HOW/LET LINK Elevations Brick received on 26.05.2021; Dwg No.01 HOWARD Floor Plans received on 26.05.2021;

Dwg No.02.1 Rev A HOWARD Elevations Render received on 26.05.2021;

Dwg No.02.2 Rev A HOWARD Elevations Brick received on 26.05.2021;

Dwg No.01 LETCHWORTH V1 Floor Plans received on 26.05.2021;

Dwg No.02.1 Rev A LETCHWORTH V1 Elevations Render received on 26.05.2021;

Dwg No.02.2 Rev A LETCHWORTH V1 Elevations Brick received on 26.05.2021;

Dwg No.01 LETCHWORTH V2 Floor Plans received on 26.05.2021; Dwg No.02.1 Rev A LETCHWORTH V2 Elevations Render received on 26.05.2021;

Dwg No.02.2 Rev A LETCHWORTH V2 Elevations Brick received on 26.05.2021;

Dwg No.01 LETCHWORTH V3 Floor Plans received on 26.05.2021; Dwg No.02.1 Rev A LETCHWORTH V3 Elevations Render received on 26.05.2021;

Dwg No.02.2 Rev A LETCHWORTH V3 Elevations Brick received on 26.05.2021;

Dwg No.01 LETCHWORTH V4 Floor Plans received on 26.05.2021; Dwg No.02.1 Rev A LETCHWORTH V4 Elevations Render received on 26.05.2021;

Dwg No.02.2 Rev A LETCHWORTH V4 Elevations Brick received on 26.05.2021;

Dwg No.01 LET/LET LINK Floor Plans received on 26.05.2021;

Dwg No.02.1 LET/LET LINK Elevations Render received on 26.05.2021;

Dwg No.02.2 Rev A LET/LET LINK Elevations Brick received on 26.05.2021;

Dwg No.01 MORRIS Floor Plans received on 26.05.2021;

Dwg No.02.1 MORRIS Elevations Render received on 26.05.2021;

Dwg No.02.2 Rev A MORRIS Elevations Brick received on 26.05.2021;

Dwg No.01 RHI/RHI LINK Floor Plans received on 26.05.2021;

Dwg No.02 RHI/RHI LINK Elevations received on 26.05.2021;

Dwg No.01 RHIWBINA - MID Floor Plans received on 26.05.2021;

Dwg No.02 Rev A RHIWBINA - Elevations Brick received on 26.05.2021;

Dwg No.01 READE V2 Floor Plans received on 26.05.2021;

Dwg No.02.1 Rev A READE V2 Elevations Render received on 26.05.2021;

Dwg No.02.2 Rev A READE V2 Elevations Brick received on 26.05.2021;

Dwg No.01 READE V3 Floor Plans received on 26.05.2021;

Dwg No.02.1 Rev A READE V3 Elevations Render received on 26.05.2021;

Dwg No.02.2 Rev A READE V3 Elevations Brick received on 26.05.2021; Dwg No.01 OSBORNE GABLE Floor Plans received on 26.05.2021;

Dwg No.02.1 Rev A OSBORNE GABLE Elevations Render received on 26.05.2021;

Dwg No.02.2 Rev A OSBORNE GABLE Elevations Brick received on 26.05.2021;

Dwg No.01 OSB/RHI/RHI/OSB LINK Floor Plans received on 26.05.2021; Dwg No.02.1 Rev A OSB/RHI/RHI/OSB LINK Elevations Render received on 26.05.2021;

Dwg No.02.2 Rev A OSB/RHI/RHI/OSB LINK Elevations Brick received on 26.05.2021;

Dwg No.01 OAKDALE Floor Plans received on 26.05.2021;

Dwg No.02.1 Rev A OAKDALE Elevations Render received on 26.05.2021;

Dwg No.02.2 Rev A OAKDALE Elevations Brick received on 26.05.2021;

Dwg No. 01 4P5P LINK Floor Plans received on 26.05.2021;

Dwg No. 02.1 Rev A 4P5P LINK Elevations Render received on 26.05.2021;

Dwg No. 02.2 Rev A 4P5P LINK Elevations Brick received on 26.05.2021;

Dwg No. 01 4P6P LINK Floor Plans received on 26.05.2021;

Dwg No. 02.1 4P6P LINK Elevations Render received on 26.05.2021;

Dwg No. 02.2 LINK Elevations Brick received on 26.05.2021;

Dwg No. 01 5P3B DQR Bungalow V2 Floor Plans received on 26.05.2021; Dwg No. 01 Rev A5P3B DQR Bungalow V2 Elevations Render received on 26.05.2021;

Dwg No. 01 5P3B DET DQR Gable Floor Plans received on 26.05.2021;

Dwg No. 02.1 5P3B DET DQR Gable Elevations Render received on 26.05.2021;

Dwg No. 02.2 1 5P3B DET DQR Gable Elevations Brick received on 26.05.2021;

Dwg No. 01 Rev A Alms Houses Ground Floor Plans received on 26.05.2021;

Dwg No. 02 Rev A Alms Houses First Floor Plans received on 26.05.2021;

Dwg No. 03 Rev A Alms Houses Elevations Sheet 1 of 2 received on 26.05.2021;

Dwg No. 04 Rev A Alms Houses Elevations Sheet 2 of 2 received on 26.05.2021;

Dwg No. 01 Rev B APARTMENT-2 2P1BX6 DQR FLATS Ground Floor Plans received on 26.05.2021;

Dwg No. 02 Rev A APARTMENT-2 2P1BX6 DQR FLATS First Floor Plans received on 26.05.2021;

Dwg No. 03 Rev A APARTMENT-2 2P1BX6 DQR FLATS Elevations Sheet 1 of 2 received on 26.05.2021;

Dwg No. 04 Rev B APARTMENT-2 2P1BX6 DQR FLATS Elevations Sheet 2 of 2 received on 26.05.2021;

Dwg No. 01 APARTMENT-3 2P1BX4 DQR FLATS Ground Floor Plans received on 26.05.2021;

Dwg No. 02 APARTMENT-3 2P1BX4 DQR FLATS First Floor Plans received on 26.05.2021;

Dwg No. 03 Rev A APARTMENT-3 2P1BX4 DQR FLATS Elevations Sheet 1 of 2 received on 26.05.2021;

Dwg No. 04 Rev A APARTMENT-2 2P1BX6 DQR FLATS Elevations Sheet 2 of 2 received on 26.05.2021;

Dwg No.01 Rev A GARAGE G2 Floor Plans and Elevations received on 26.05.2021;

Dwg No.01 Rev A GARAGE G3 Floor Plans and Elevations received on 26.05.2021;

Dwg No.01 Rev A GARAGE G4 Floor Plans and Elevations received on 26.05.2021;

Dwg No.01 Rev A GARAGE G6 Floor Plans and Elevations received on 26.05.2021;

Dwg No.01 SALES GARAGE Floor Plans and Elevations received on 26.05.2021;

Dwg No. 2078-D01 External Details 1800mm Screen Wall received on 26.05.2021;

Dwg No. 2078-D02 External Details 1800mm Close Board Fence received on 26.05.2021;

Dwg No. 2078-D03 External Details 1200mm Close Board Fence received on 26.05.2021;

Dwg No. 2078-D04 External Details 1800mm Close Board Gate received on 26.05.2021;

Dwg No. 2078-D05 External Details 1100mm High Ball Top Railings received on 26.05.2021;

Dwg No. 2078-D06 External Details 450mm High Stone Wall received on 26.05.2021;

Dwg No. SL-01 Sales Layout Plan received on 26.05.2021;

Dwg No. 461148-15-02-01 Site Entrance Layout received on 26.05.2021; Dwg No. 461148-15-02-02 Site Compound Layout Phase 1 received on 26.05.2021;

Dwg No. 461148-15-02-03 Site Compound Layout Phase 2 received on 26.05.2021;

Dwg No. EW-01 Rev G External Works Sheet 1 of 2 received on 31.08.2021; Dwg No. EW-02 Rev G External Works Sheet 1 of 2 received on 31.08.2021;

Dwg No. SV-01 Rev B Services Layout Sheet 1 of 2 received on 31.08.2021;

Dwg No. SV-02 Rev B Services Layout Sheet 1 of 2 received on 31.08.2021;

Dwg No. SEC-02 Rev B Additional Sections received on 31.08.2021;

Dwg No. 0001 Rev P12 Proposed Levels and Retaining features received on 31.08.2021;

Confirmation of Travel Plan co-ordinator letter received on 26.05.2021; Travel Plan prepared by Acstro Limited received on 26.05.2021;

Ecological Construction Method Statement prepared by Be Ecological Ltd Partnership received on 31.08.2021;

Reptile Survey prepared by Be Ecological Ltd Partnership received on 31.08.2021;

Preliminary Ecological Appraisal Report prepared by JBA consulting received on 26.05.2021;

Great Crested Newt Report prepared by JBA consulting received on 26.05.2021; National Vegetation Classification Survey Report prepared by JBA consulting received on 26.05.2021;

Construction Environmental Management Plan (CEMP) prepared by Lovell received on 31.08.2021;

Geo-Environmental Assessment prepared by Earth Science Partnership received on 31.08.2021;

Geotechnical and Geo-Environmental Report prepared by Terrafirma received on 31.08.2021;

Remediation Strategy Report prepared by Terra Firma received on 26.05.2021; Section Through Root Protection and Linear Drain received on 11.10.2021; Tree Protection Plan received on 11.10.2021;

Tree Retention/Removal Plan received on 11.10.2021; and

Arboricultural Method Statement prepared by Treescene Arboricultural Consultants dated 05th October 2021 received on 11.10.2021.

REASON: To ensure that the development is carried out only as approved by the Local Planning Authority.

- 03) Prior to the construction of the external surfaces of the development hereby approved details of the materials to be used, in electronic or printed format shall be submitted to and approved in writing by the Local Planning Authority. The development shall be carried out in accordance with the approved details. REASON: In the interests of the visual amenity of the area in accordance with policy SP6 and CW2 of the adopted Caerphilly County Borough Local Development Plan up to 2021.
- 04) Prior to occupation of the development a scheme shall be submitted to and agreed in writing by the Local Planning Authority indicating full engineering details of the road layout with sections, street-lighting and surface water drainage and a detailed programme for the provision of the proposed highways. The development shall be carried out in accordance with the agreed details. REASON: In the interests of highway safety in accordance with policy CW3 of the adopted Caerphilly County Borough Local Development Plan up to 2021.
- 05) Unless an endorsed Agreement under Section 38 of the Highways Act 1980 has been completed a detailed programme for the provision of the proposed

highways and highway alterations including all stages in the statutory process for approval thereof together with a similarly detailed programme for the construction, completion and future maintenance of the proposed highways shall be submitted to and approved in writing by the Local Planning Authority before any construction works are commenced on site.

RÉASON: In the interests of highway safety in accordance with policy CW3 of the adopted Caerphilly County Borough Local Development Plan up to 2021.

- 06) The development shall not be occupied until the area indicated for the parking of vehicles has been laid out in accordance with the submitted plans and that area shall not thereafter be used for any purpose other than the parking of vehicles. REASON: In the interests of highway safety in accordance with policy CW3 of the adopted Caerphilly County Borough Local Development Plan up to 2021.
- 07) Prior to the occupation of the dwelling(s) hereby approved all hard surfacing within the curtilage(s) shall have been:

1) constructed in porous or permeable materials, or

2) provided with drainage to direct run-off water from the hard surface to a porous or permeable area or surface within the curtilage of the dwellinghouse, and

3) where a surface is to be used as a parking area or drive it shall not be constructed in loose materials,

and thereafter those areas shall be permanently maintained so as to comply with requirements 1), 2) and 3) of this condition.

REASON: To provide a sustainable drainage system and avoid loose materials being taken out onto the highway in accordance with policies CW3 and SP6 of the adopted Caerphilly County Borough Local Development Plan up to 2021.

08) Notwithstanding the provisions of the Town and Country Planning (General Permitted Development) Order 1995 (or any order revoking or re-enacting that order, with or without modification), the garages hereby approved shall not be physically altered or converted to any other domestic purpose without the prior approval of the Local Planning Authority. The garages shall be made available at all times for the parking of motor vehicles associated with the residential use of the dwellings hereby approved.

REASON: In the interests of highway safety in accordance with policy CW3 of the adopted Caerphilly County Borough Local Development Plan up to 2021.

09) Notwithstanding the submitted plans prior to the commencement of the development a revised scheme depicting hard and soft landscaping together with a programme of long term maintenance of the landscaping shall be submitted to and agreed in writing by the Local Planning Authority. The agreed details shall be carried out in the first planting and/or seeding season following the occupation of the development. Any trees or plants which within a period of 5 years from the completion of the development die or are removed, or become seriously damaged or diseased, shall be replaced in the next planting season with others

of similar size and species unless the Local Planning Authority gives written consent to any variation.

REASON: In the interests of the visual amenity of the area in accordance with policies CW2 and SP6 of the adopted Caerphilly County Borough Local Development Plan up to 2021.

- 10) Prior to the commencement of development, a scheme for the creation/ translocation of the important grassland on site shall be submitted to and approved in writing by the Local Planning Authority. The scheme shall include details of translocation/planting, a management plan, details on securing of appropriate land, methods of securing this eg legal agreement/S106 and a post development monitoring plan. The scheme shall be implemented as agreed unless otherwise in agreed in writing with the Local Planning Authority. REASON: To provide biodiversity conservation measures, in accordance with Part 1 Section 6 of the Environment (Wales) Act 2016, and policy contained in Planning Policy Wales (2021) and Technical Advice Note 5: Nature Conservation and Planning (2009).
- Prior to the commencement of development, a biodiversity strategy shall be submitted to and approved in writing by the Local Planning Authority. The strategy shall include, but not be exclusively limited to:
 Details of off-site habitat creation or improvement (grassland);
 Habitat creation or improvement, further to that required as mitigation and compensation, to help the site achieve no net-loss to biodiversity. (Including a management plan for such a site);
 Enhancements for bats and birds (bird and bat boxes shall be provided on a minimum of 25% of the total number of units on site);
 Restriction of timing on vegetation clearance to protect breeding birds;
 Sensitive lighting plan for the benefit of biodiversity; and

Management plan for all retained and created areas, and newly created areas such as but not limited to highway verges and amenity areas that are for the benefit of biodiversity.

The strategy shall be implemented as agreed.

REASON: To provide biodiversity conservation measures, in accordance with Part 1 Section 6 of the Environment (Wales) Act 2016, and policy contained in Planning Policy Wales (2021) and Technical Advice Note 5: Nature Conservation and Planning (2009).

12) Notwithstanding the provisions of the Town and Country Planning (General Permitted Development) Order 1995 (or any order revoking or re-enacting that order) with or without modification, no fences, gates, walls, hedges or other means of enclosure shall be erected or planted within the curtilage of any dwelling forward of the front walls of those dwellings hereby permitted or between the dwellings and any adjacent highway, driveway, footpath or car parking space other than those indicated in the approved plans without the approval of the Local Planning Authority.

REASON: To retain the open character of the development in the interests of visual amenity in accordance with policies CW2 and SP6 of the adopted Caerphilly County Borough Local Development Plan up to 2021.

13) Notwithstanding the provisions of the Town and Country Planning (General Permitted Development) Order 1995 (or any order revoking and re-enacting that order) with or without modification, no enlargement to the roof consisting of an addition to or alteration to its roof shall be constructed without the approval of the Local Planning Authority.

REASON: In the interests of visual amenity in accordance with policy CW2 of the adopted Caerphilly County Borough Local Development Plan up to 2021.

- 14) Notwithstanding the provisions of the Town and Country Planning (General Permitted Development) Order 1995 (or any order revoking and re-enacting that order) with or without modification, no windows or dormer windows, other than those expressly authorised by this permission, shall be constructed without the approval of the Local Planning Authority. REASON: In the interests of residential amenity in accordance with policy CW2 of the adopted Caerphilly County Borough Local Development Plan up to 2021.
- 15) The development hereby approved shall make provision for gigabit capable broadband infrastructure to serve all of the approved dwellings. The necessary infrastructure required shall be installed prior to the occupation of the first dwelling.

REASON: To provide the necessary infrastructure to serve the development in accordance with Policy 13 of Future Wales: The National Plan 2040.

Discharge of Conditions

DOC) Condition 01 of planning consent 20/0047/OUT

Approval of the details of the access, appearance, landscaping, layout and scale of the development (hereinafter called "the reserved matters") shall be obtained from the Local Planning Authority in writing before development is commenced and shall be carried out as approved.

DECISION: There is no decision for the Local Planning Authority to make in respect of Condition 01.

DOC) Condition 02 of planning consent 20/0047/OUT

Plans and particulars of the reserved matters referred to in Condition 01) above, relating to the access, appearance, landscaping, layout and scale of the development, shall be submitted in writing to the Local Planning Authority and shall be carried out as approved.

DECISION: There is no decision for the Local Planning Authority to make in respect of Condition 02.

DOC) Condition 06 of planning consent 20/0047/OUT

No operations of any description (including all forms of development, tree felling, tree pruning) shall commence on site until a detailed Arboricultural Method Statement, which shall include a Tree Protection Plan and detailed schedule of works, has been submitted to and approved in writing by the Local Planning Authority. The development shall be carried out in full compliance with the Arboricultural Method Statement. DECISION: Details Agreed.

DOC) Condition 07 of planning consent 20/0047/OUT Prior to the commencement of the development a scheme shall be submitted to and agreed in writing by the Local Planning Authority to deal with the contamination of the site. That scheme shall include a ground investigation and a risk assessment to identify the extent of the contamination and the measures to be taken to avoid risk to the occupants of the development when the site is developed. The development shall be carried out in accordance with the approved scheme.

DECISION: Details Agreed.

DOC) Condition 10 of planning consent 20/0047/OUT

Prior to the development commencing on the construction of any roads, drainage, or buildings hereby approved a scheme for dust mitigation shall be submitted to and agreed in writing with the Local Planning Authority. Thereafter the agreed scheme shall be employed as necessary to deal with dust arising from construction works.

DECISION: Details agreed.

DOC) Condition 11 of planning consent 20/0047/OUT

Prior to the development commencing on the construction of any roads, drainage, or buildings hereby approved a scheme for noise mitigation shall be submitted to and agreed in writing with the Local Planning Authority. Thereafter the agreed scheme shall be employed as necessary to deal with noise arising from construction works.

DECISION: Details agreed.

- DOC) Condition 14 of planning consent 20/0047/OUT Prior to the commencement of any works on site, details of the method of clearance/felling provision shall be submitted to the Local Planning Authority for approval. The approved details will be strictly complied with. DECISION: Details agreed.
- DOC) Condition 17 of planning consent 20/0047/OUT Prior to commencement on site a residential travel plan shall be submitted to and approved by the Local Planning Authority and thereafter implemented in accordance with any timescales contained therein. DECISION: Details agreed.

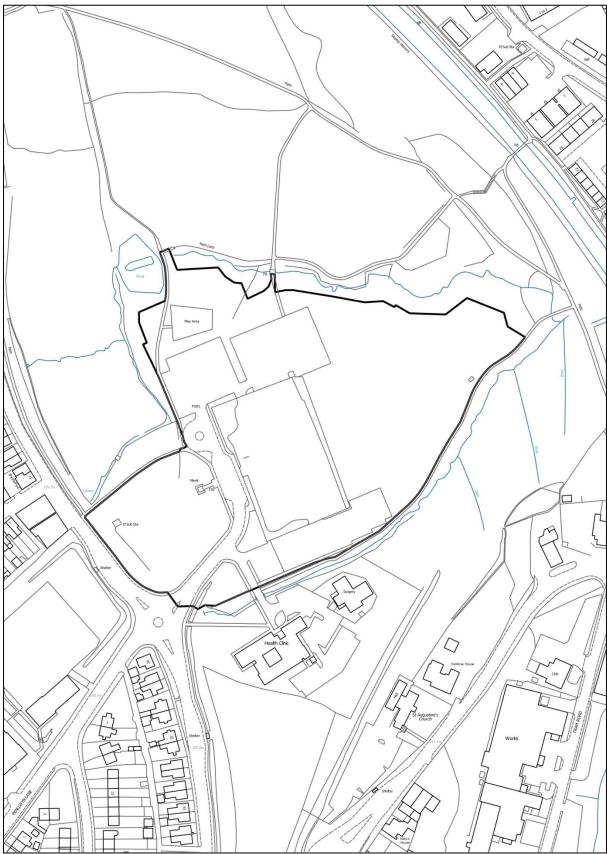
DOC) Condition 18 of planning consent 20/0047/OUT

DECISION: Prior to the commencement of the development details shall be submitted to the Local Planning Authority detailing proposed improvement works to Public footpath (footpath reference: 88) that runs along the southern boundary of the site. The agreed improvement works shall be completed prior to first occupation of any of the dwellings approved. DECISION: Details agreed.

Advisory Note(s)

This page is intentionally left blank

21/0585/RM



This page is intentionally left blank